# SECTION 24: DESIGNATIONS

## CONTENTS

24.1	Intr	oductio	n	1
24.2	Ass	essing t	he Environment of Designations: Outline Plans	1
24.3	Rul	es: Trea	Itment of Designated Roads	1
	R24.3	3.1 Tre	eatment of Designated Roads	1
24.4	Ар	pendix 2	24A	2
Tabl	e 1: S	Schedul	e of Designations	3
Atta	chm	ent 1	Linton Military Camp	49
Atta	chm	ent 2	State Highway Designations	50
	2.1	State Hig	Jhway 3	50
	2.2	State Hig	phway 56	50
	2.3	State Hig	phway 57	50
	2.4	State Hig	jhway 54	50
	2.5	Designa	tion alterations	50
			Alteration of Designation #15 State Highway 3 at the Intersection nd Grey St	n 51
Atta	chm	ent 3:	Air Designation Profile	52
Atta	chm	ent 3A:	Extent of Air Designation	53
Atta	chm	ent 3B	Conditions – Air Space Designation	54
Atta	chm	ent 4:	Conditions – Chorus/Telecom Designations	55
		ent 5: Tonga)	Purpose and Conditions for Oranga Tamariki Residence (Te Au Designation	61
Tabl	e 2:		Schedule of Heritage Orders	62







## 24. DESIGNATIONS

### 24.1 Introduction

In general, land that is used or is proposed to be used for a public work is 'designated' for that specific work (e.g. road, school, police station). Any Minister of the Crown or local authority which has financial responsibility for a public work has the power (under Sections 168 and 168A of the Act) to require the Council to include a designation of land for any such work in its District Plan.

Approved network utility operators also have this power. In this context Ministers of the Crown, local authorities and approved network utility operators are 'requiring authorities'. A requirement for a designation by a requiring authority is referred to as a notice of requirement. When the requirement is included in the Plan, following Council assessment and requiring authority confirmation, it becomes a designation.

When land is designated in the District Plan it can be used for the designated purpose. Certain conditions may apply to the designation and these are stipulated in the Plan. If any person wishes to use the land in a way that would hinder or prevent the designated work, that person must obtain the prior written consent of the relevant requiring authority. All designated land has an underlying zoning (generally the zoning which applies to adjacent land) and this zoning applies where a designation is removed or for activities which are not in accordance with the designation. All designated land is specifically identified on the Planning Maps. An accompanying Schedule indicates the body having financial responsibility for the designated work or use, any further description of the designation where necessary, and the relevant underlying zoning.

## 24.2 Assessing the Environment of Designations: Outline Plans

An outline plan of a public work, project, or work to be undertaken on designated land must be submitted by the requiring authority to the Council to allow any changes to be requested by the Council before the proposed work is commenced (refer Section 176A, RMA). An outline plan is not required if the actual work is already approved under the Act or if the details of the work have been incorporated into the requirement or if the Council waives the requirement.

An outline plan must show the physical features of the work, its location and relationship to the site and any other matters to avoid, remedy or mitigate any adverse effects on the environment. The outline plan procedure enables Council to better ascertain the effects of future development and ensure they are controlled.

### 24.3 Rules: Treatment of Designated Roads

#### R24.3.1 TREATMENT OF DESIGNATED ROADS

All roads identified on the Planning Maps constitute a designation for roading purposes. Any roads, whether constructed or not, shall be given an underlying zoning of the adjoining property. The centreline of the road shall act as the zone boundary, should two different zones adjoin each other.

#### NOTE TO PLAN USERS

The centreline of the road is the mid-point between the edges of the formed or designated roadway (i.e. those roads shown on the Planning Maps that are uncoloured). The centreline can be visible (e.g. a white line painted along the middle of the road) or notional (e.g. the middle of a median strip).



For the purposes of R24.3.1, the median strip (notional centreline) of the existing formed road around the perimeter of The Square delineates the zone boundary between the Recreation Zone and Inner Business.

#### Explanation

At the time of stopping a road under the Local Government Act 1974 and/or a designation for roading purposes is removed under Section 182 of the Resource Management Act 1991, the zoning of the land affected by those actions will revert to the underlying zoning and be subject to the requisite provisions for that zone.

Activities that do not meet the purpose for which the designation is made (i.e. roading purposes) will be assessed under the rules for the relevant zone in which the road is located in accordance with Section 176 of the Resource Management Act 1991.

### 24.4 Appendix 24A

Appendix 24A which follows, contains a Schedule of the Designations within the City including details of the designating authority and the location of the designated site.



#### Table 1: Schedule of Designations

Site Reference Number	Legal Description and Location	Designated Purpose	Requiring Authority	Underlying Zoning	Planning Map Index	Further Details (e.g. source documents, duration period longer than 5 years)
1.	Lot 2 DP 83677 (10-12 Guildford Street, Ashhurst)	Ashhurst Community Policing Area	Minister of Police	Residential	10	
2.	Lot 3 DP 24699 Palmerston North (94 Highbury Avenue)	Highbury Community Policing Centre	Minister of Police	Residential	25	
3.	(i) North Island Main Trunk Railway (NIMTL) (ii) Palmerston North - Gisborne	Railway Purposes	KiwiRail Holdings Limited	As shown on planning maps	9, 10, 14	
4.	Camp Road, Linton (See Attachment 1 for full legal description)	Linton Military Camp - Defence Purposes	Minister of Defence	Rural	30, 31, 37, 38	



Site Reference Number	Legal Description and Location	Designated Purpose	Requiring Authority	Underlying Zoning	Planning Map Index	Further Details (e.g. source documents, duration period longer than 5 years)
5.	Section 1 SO 37467 (CT46C/871), City of Palmerston North. (486 Main Street)	Justice Purposes	Minister of Justice	Inner Business	25	
6.	Part Maori Block 2 Kairanga, Section 1 SO 37908 (546 Camp Road)	Correction Purposes	Minister of Corrections	Rural	30, 37	
7.	Part Lots 6, 7 and 8 on DP 276 (621-623 Main Street Palmerston North).	Telecommunication and Radio communication Purposes	The Radio Network - Limited	Outer Business	19	
8.	Lot 1 DP 78675, (CT 45B/167, Milson Airport)	Air Navigation Aids (Very High Frequency Omni -Directional Radio Range and Distance Measuring Station)	Airways Corporation of New Zealand Limited	Rural	13	See Attachment 3,3A and 3B for explanatory diagrams and conditions; also includes Air Designation with associated controls.



Site Reference Number	Legal Description and Location	Designated Purpose	Requiring Authority	Underlying Zoning	Planning Map Index		Further Details (e.g. source documents, duration period longer than 5 years)
9.	Lot 1 DP 48006 (23 Flygers Line)	Electricity Substation (Milson)	Powerco Limited	Rural	12		
10.	Lot 1 DP 31872 (91 Old West Road)	Electricity Substation (Turitea)	Powerco Limited	Rural	32		
11.	Lot 1 DP 85504 (54-66 Pascal Street)	Electricity Substation (Pascal St)	Powerco Limited	Residential	25		
12.	Lot 1 DP 33199 (542 Main Street)	Electricity Substation (Main St)	Powerco Limited	Outer Business	19		
13.	Lot 1 DP 86756 (157 Keith Street)	Electricity Substation (Keith St)	Powerco Limited	Industrial	20		
14.	Sections 1 and 2 on SO Plan 31388 and Section 1 on SO Plan 32250 (146 Harts Road)	Electricity Substation (Linton Substation)	Transpower NZ Limited	Rural	39		
15.	State Highways 3, 56 and 57(See Attachments 2 and 2A)	To undertake maintenance, operation and use of, and improvements to the State Highway network.	New Zealand Transport Agency	Road	9, 10, 11, 12, 14, 15, 16, 19, 20, 21, 22, 24, 26, 27, 30, 32, 38, 43, 44, 48	,	See Attachments 2 and 2A for further details



Site Reference Number	Legal Description and Location	Designated Purpose	Requiring Authority	Underlying Zoning	Planning Map Index	Further Details (e.g. source documents, duration period longer than 5 years)
16.	Section 296 TN of Ashhurst (CT WN35C/1000, 185 Cambridge Avenue Ashhurst)	Telecommunication and Radio communication and Ancillary Purposes	Chorus New Zealand Ltd	Residential	10	Subject to Conditions (see Attachment 4)
17.	Section 1 SO 23694 (CT WN 36A/666, 5 Turitea Road)	Telecommunication and Radio communication and Ancillary Purposes	Chorus New Zealand Ltd.	Residential	32	Subject to Conditions (see Attachment 4)
17A.	Section 1 SO 23694 (CT WN 36A/666, 5 Turitea Road)	Telecommunication and Radio communication and Ancillary Purposes	Telecom New Zealand Ltd.	Residential	32	Subject to Conditions (see Attachment 4)
18.	Sections 656 and 657 Town of Palmerston North (CT WN 36C/227, 508-514 Main Street and 399-405 Church Street)	Telecommunication and Radio communication and Ancillary Purposes	Telecom New Zealand Ltd.	Inner Business	19, 25	Subject to Conditions (see Attachment 4)
19.	Lot 1 DP 66922 (CT WN 35C/390, 105 Roberts Line)	Telecommunication and Radio communication and Ancillary Purposes	Chorus New Zealand Ltd.	Residential	13	Subject to Conditions (see Attachment 4)



Site Reference Number	Legal Description and Location	Designated Purpose	Requiring Authority	Underlying Zoning	Planning Map Index	Further Details (e.g. source documents, duration period longer than 5 years)
20.	Lot 1 DP 68610 (CT WN 37A/983, 174 Fairs Road)	Telecommunication and Radio communication and Ancillary Purposes	Chorus New Zealand Ltd.	Industrial	19	Subject to Conditions (see Attachment 4)
21.	Lot 2 DP 76428 (CT WN 43C/36, 3 Henley Court)	Telecommunication and Radio communication and Ancillary Purposes	Chorus New Zealand Ltd.	Residential	19	Subject to Conditions (see Attachment 4)
22.	Lot 2 DP 426330 (131 Airport Drive)	Meteorological Purposes including existing Automatic Weather Station.	Meteorological Service of New Zealand	Airport	12	
23.	Pt Lot 2 DP 4733, Pt Section 67 Manchester District (Raukawa Road)	Water and Waste Services	Palmerston North City Council	Rural	15	
24.	Lot 1 DP 34025 (31 Bennett Street)	Stormwater Ponding Areas	Palmerston North City Council	Flood Protection	19	
25.	Lot 1 DP 45683 (133-137 Fairs Road)	Stormwater Ponding Areas	Palmerston North City Council	Flood Protection	19	



Site Reference Number	Legal Description and Location	Designated Purpose	Requiring Authority	Underlying Zoning	Planning Map Index	Further Details (e.g. source documents, duration period longer than 5 years)
26.	Lot 1 DP 26198, Pt Lot 2 DP 26198, Pt Lot 4 DP 26198, Lot 6 DP 26198 (65-69 Totara Road)	Water and Waste Services	Palmerston North City Council	Industrial	30, 31	See also Site Reference Number 28 and 85
27.	Lot 1 DP 27382 (24 Petersens Road)	Water and Waste Services	Palmerston North City Council	Rural	26	
28.	Lot 3 DP 26198, Lot 5 DP 26198, Lot 1 DP 29669 (75 Totara Road)	Refuse Collection/ Disposal Area and Material Recovery Facilities	Palmerston North City Council	Industrial	30, 31	See also Site Reference Number 26
29.	Part Lot 2 DP 42126 (65 Roberts Line)	Water Supply Services	Palmerston North City Council	Industrial	13	
30.	Lot 17 and 18 DP 2938 (159-159A Botanical Road)	Water Supply Services	Palmerston North City Council	Recreation, Flood Protection	25	



Site Reference Number	Legal Description and Location	Designated Purpose	Requiring Authority	Underlying Zoning	Planning Map Index	Further Details (e.g. source documents, duration period longer than 5 years)
31.	Lot 3 DP 82859 (476 Featherston Street)	Water Supply Services	Palmerston North City Council	Recreation	20	
32.	Lot 1 DP 30234 and Lot 1 DP 71650 (1482 Colyton Road)	Water Supply Services	Palmerston North City Council	Rural	5	
33.	Pt Section 67 Subdivision P, Manchester District (68-70 Hacketts Road)	Water Supply Services	Palmerston North City Council	Rural	15	
34.	Lot 1 DP 86532 (58 Oram Drive)	Water Supply Services	Palmerston North City Council	Rural	39	
35.	Lot 1 DP 18928, Pt Section 309 TN OF Fitzherbert, Lot 1 DP 4586, Section 18 Blk XIX Mangahao SD, Lot 2 DP 4586, Section 273 TN OF Fitzherbert, Section 2 SO 37039, Lot 4	Water Supply Services	Palmerston North City Council	Rural	40, 41, 45, 46, 47, 49, 50, 52	



Site Reference Number	Legal Description and Location	Designated Purpose	Requiring Authority	Underlying Zoning	Planning Map Index	Further Details (e.g. source documents, duration period longer than 5 years)
	DP 4586, Pt Section 308 TN OF Fitzherbert, Pt Section 306 TN OF Fitzherbert, Pt Section 276 TN OF Fitzherbert, Pt Section 272 TN OF Fitzherbert, Section 17 Blk XIX Mangahao SD, Lot 3 DP 4586, Lot 1 DP 10191, Pt Section 309 TN OF Fitzherbert Pt Section 307 TN OF Fitzherbert (159 Water Works Road)					
37	Lot 16 DP 20383 (118 Stanford North Street, Ashhurst)	Education Purposes	Minister of Education	Residential	10	





Site Reference Number	Legal Description and Location	Designated Purpose	Requiring Authority	Underlying Zoning	Planning Map Index	Further Details (e.g. source documents, duration period longer than 5 years)
38.	Sections 11-14 TN OF Ashhurst, Sections 29-32 TN OF Ashhurst, Sections 52-58 TN OF Ashhurst, Sections 65-71 TN OF Ashhurst, Pt Section 64 TN OF Ashhurst, Pt Section 1 SO 35481, Pt Section 51 TN OF Ashhurst, Lot 2 DP 88929 (96 Cambridge	Education Purposes	Minister of Education	Residential	10	
39.	Pt Section 233 TN OF Fitzherbert, Lot 2 DP 89373, Pt Section 233 TN OF Fitzherbert, Section 1 SO 25214 (169 Fitzherbert East Road, Aokautere School)	Education Purposes	Minister of Education	Rural	26, 27	



Site Reference Number	Legal Description and Location	Designated Purpose	Requiring Authority	Underlying Zoning	Planning Map Index	Further Details (e.g. source documents, duration period longer than 5 years)
40.	Lots 1 and 2 DP 30786 (55-57 Herbert Avenue, Cloverlea Primary School)	Education Purposes	Minister of Education	Residential	19	
41.	Pt Lots 3, 4, 6 DP 7438 (45 Somerset Crescent, Highbury Primary School)	Education Purposes	Minister of Education	Residential	19	
42.	Pt Lot 105 DP 21106 (24 Brighton Crescent, Takaro Primary School)	Education Purposes	Minister of Education	Residential	25	
43.	Pt Lot 66 DP 19499, Lot 234 DP 29133 (18 Rochester Street, Awapuni School)	Education Purposes	Minister of Education	Residential	25	



Site Reference Number	Legal Description and Location	Designated Purpose	Requiring Authority	Underlying Zoning	Planning Map Index	Further Details (e.g. source documents, duration period longer than 5 years)
44.	Lot 16 DP 22415, Pt Lots 18 and 19 DP 2826, Pt Lots 8 and 9 DP 533 (95 Slacks Road, Riverdale Primary School)	Education Purposes	Minister of Education	Residential	25, 31	
45.	Pt Sec 1019 and 1020 TN of Palmerston North (196 College Street, West End Primary School)	Education Purposes	Minister of Education	Residential	25	



Site Reference Number	Legal Description and Location	Designated Purpose	Requiring Authority	Underlying Zoning	Planning Map Index	Further Details (e.g. source documents, duration period longer than 5 years)
46.	Lots 3-8 DEEDS 364, Pt Lot 1 DP 3819, Lot 2 DP 3819, Pt Subdivisions 5 SECT 277 TN OF Palmerston North, Subdivisions 6-8 SECT 277 TN OF Palmerston North, Lots 13-16 DEEDS 497 (201 Featherston Street, Central Normal School)	Education Purposes	Minister of Education	Residential	19	
47.	Pt Sec 1082 and Pt Sec 1084 Town of Palmerston North (402 College Street, College Street Primary School)	Education Purposes	Minister of Education	Residential	25, 26	



Site Reference Number	Legal Description and Location	Designated Purpose	Requiring Authority	Underlying Zoning	Planning Map Index	Further Details (e.g. source documents, duration period longer than 5 years)
48.	Pt Lot 1 DP 8494, Lot 2 DP 8494, Lot 2 DP 25282, Pt Lot 11 Deeds 176 (25 Russell Street, Russell Street School)	Education Purposes	Minister of Education	Residential	19	
49.	Pt Lots 221 and 222 DP 791, Lot 6 DP 20871 (227 Albert Street, Hokowhitu Primary School)	Education Purposes	Minister of Education	Residential	26	
50.	Pt Lots 170 and 171 DP 791, Pt Section 169 Blk XI Kairanga SD (552 Ruahine Street, Winchester Primary School)	Education Purposes	Minister of Education	Residential	26	



Siłe Reference Number	Legal Description and Location	Designated Purpose	Requiring Authority	Underlying Zoning	Planning Map Index	Further Details (e.g. source documents, duration period longer than 5 years)
51.	Lots A-G DP 180, Lot 1 DP 4626, Pt Subdivision 4 SECT 167 TN of PN, Sec 1633 and 1634 TN of PN, Pt Section 181 TN of PN (201 Ruahine Street, Terrace End Primary School)	Education Purposes	Minister of Education	Residential	20	
52.	Lot 1 DP 14386 (38 Kipling Street, Roslyn Primary School)	Education Purposes	Minister of Education	Residential	13	
53.	Lot 11 DP 55047, Pt Lot 1 DP 4946 (7 Rutland Place, Milson Primary School)	Education Purposes	Minister of Education	Residential	12	
54.	Lot 25 DP 24003 (41 Parkland Crescent, Parkland Primary School)	Education Purposes	Minister of Education	Residential	20	See also Site Reference Number 65



Site Reference Number	Legal Description and Location	Designated Purpose	Requiring Authority	Underlying Zoning	Planning Map Index	Further Details (e.g. source documents, duration period longer than 5 years)
55.	Pt Lot 8 and Lots 9- 15 DP 14466, Pt Lots 4-15 DP 534, Lot 2 DP 23998 (25 Freyberg Street, Ross Intermediate School)	Education Purposes	Minister of Education	Residential	20	
56.	Sec 973 and Pt Sec 974 TN of PN, Pt Lot 1 DP 1293, Pt Lot 1 DP 2450, Lots 6-8 DP 13691, Lot 5 and Pt Lots 6 and 10 DP 1111 (56 Linton Street and 300 Ferguson Street, Palmerston North Intermediate Normal School)	Education Purposes	Minister of Education	Residential	25	



Site Reference Number	Legal Description and Location	Designated Purpose	Requiring Authority	Underlying Zoning	Planning Map Index	Further Details (e.g. source documents, duration period longer than 5 years)
57.	Pt Section 239 and 1718 and Section 1775 Town of PN, Pt Lots 39-44 Deeds 189, Lot 1 DP 16660 (263 Featherston Street, Palmerston North Boys High School)	Education Purposes	Minister of Education	Residential	19	
58.	Pt Sec 248 and 249 TN of PN, Pt Lot 3 DP 9782, Pt Lot 1 DP 13872, Lot 31 DP 15266, Lot 1 DP 311778, Lot 1 DP 417868 (33 Freyberg Street, Freyberg High School)	Education Purposes	Minister of Education	Residential	20	



Site Reference Number	Legal Description and Location	Designated Purpose	Requiring Authority	Underlying Zoning	Planning Map Index	Further Details (e.g. source documents, duration period longer than 5 years)
59.	Lots 5-7 and Pt Lots 8, 10, 11 DP 545, Lots 1 and 2 DP 11820, Lot 4 DP 12393, Lot 1 DP 304043 (226 Fitzherbert Avenue, Palmerston North Girls High School)	Education Purposes	Minister of Education	Residential, Recreation	25	Condition attached – refer to file 2696-3-11
61.	Lot 1 DP 31020, Lot 16 DP 45502, Lot 2 DP 335215 (434 Botanical Road, Awatapu College)	Education Purposes	Minister of Education	Residential	25	
62.	Lot 88 DP 49973 (59 Herbert Avenue, Cloverlea Kindergarten)	Education Purposes	Minister of Education	Residential	19	
63.	Lot 67 DP 23458 (7 Radnor Place, Takaro Kindergarten)	Education Purposes	Minister of Education	Residential	25	



Site Reference Number	Legal Description and Location	Designated Purpose	Requiring Authority	Underlying Zoning	Planning Map Index	Further Details (e.g. source documents, duration period longer than 5 years)
64.	Lot 2 DP 68888 (20 Alexander Street, Awapuni Kindergarten)	Education Purposes	Minister of Education	Residential	25	
65.	Lot 25 DP 24003, Pt Subdivision 1 Sect 386 TN of PN (41 Parkland Crescent, Parkland Kindergarten)	Education Purposes	Minister of Education	Residential	20	
66.	Lot 55 and Pt Lot 54 DP 15409 (120 Savage Crescent, Awatapu IHC Special School)	Education Purposes	Minister of Education	Residential	25	
67.	Lot 3 DP 25599 (228 Botanical Road, Monrad Intermediate School)	Education Purposes	Minister of Education	Residential	25	



Siłe Reference Number	Legal Description and Location	Designated Purpose	Requiring Authority	Underlying Zoning	Planning Map Index	Further Details (e.g. source documents, duration period longer than 5 years)
68.	Lot 13 DP 54885, Lot 23 DP 338442, Lot 1 DP 338442 (88 Rhodes Drive, Te Kura Kaupapa Maori-o- Manawatu)	Education Purposes	Minister of Education	Residential	13	Conditions attached – refer to file OA 14464591
69.	Pt Sec 178, Sec 424 and 425 Town of Fitzherbert (208 Old West Road, Tiritea Primary School)	Education Purposes	Minister of Education	Rural	38	
70.	Lot 1 DP 66449, Lot 1 DP 66444, Pt Subdivision 48 and Subdivision 49 and 50 of 415 TN of PN (96-110 James Line)	Cemetery (Kelvin Grove)	Palmerston North City Council	Recreation	13, 14	
70A	Lot 2 DP 83249 (128 James Line)	Cemetery Extension (Kelvin Grove)	Palmerston North City Council	Recreation	13, 14	Conditions attached - refer to file OA 9327876



Site Reference Number	Legal Description and Location	Designated Purpose	Requiring Authority	Underlying Zoning	Planning Map Index	Further Details (e.g. source documents, duration period longer than 5 years)
72.	Section 1685 TN of PN (Napier Road)	Cemetery (Ashhurst)	Palmerston North City Council	Recreation	10	
73.	Pt Section 1537 TN of PN (61 Napier Road)	Cemetery (Terrace End)	Palmerston North City Council	Recreation	20	
74.	Lot 3 DP 82353, Lot 2 DP 82353, Lot 66 DP 81704, Lot 4 DP 314972, Lot 31 DP 331630, Lot 2 DP 439191	Proposed Reserves - Aokautere	Palmerston North City Council	Residential and Rural	32, 33	
75.	Lot 1 DP 83868 (Napier Road)	Recreation Purposes	Palmerston North City Council	Conservation and Amenity	10	
76.	Pt Sections 910, 912 and Sections 905, 907, 909, 910, 911, 913 TN of PN, Lot 1 DP 3201, Lot 1 DP 5817 (549 Ferguson Street)	Local Authority works depot including: • stockpiling and loading of aggregates and asphalt • truck, motor vehicle and plant storage and maintenance • fuel storage and	Palmerston North City Council	Residential	20	



Site Reference Number	Legal Description and Location	Designated Purpose	Requiring Authority	Underlying Zoning	Planning Map Index	Further Details (e.g. source documents, duration period longer than 5 years)
		<ul> <li>dispensing</li> <li>workshops for mechanical, carpentry, electronic, concrete and other trades</li> <li>plant nursery, propagating storage and sales</li> <li>waste materials recycling</li> <li>offices and staff facilities associated with depot activities</li> <li>parking</li> <li>warehouse storage of materials</li> <li>yard storage of materials</li> <li>Retailing ancillary to the above activities.</li> </ul>				
77.	Lots 20 and 21 DP 81951 (113 Hillcrest Drive)	Proposed Reserve - Hillcrest Drive	Palmerston North City Council	Residential	13	
78.	Lot 11 DP 390293 (Schnell Drive)	Proposed Road Extension – Snell Drive	Palmerston North City Council	Residential	13	



Site Reference Number	Legal Description and Location	Designated Purpose	Requiring Authority	Underlying Zoning	Planning Map Index	Further Details (e.g. source documents, duration period longer than 5 years)
79.	Lot 2 DP 61134, Lot 1 DP 29085, Lot 3 DP 29085, Lot 1 DP 52960, Lot 2 DP 29085, Lot 4 DP 52621	Widening of Pitt Street	Palmerston North City Council	Inner Business	25	
80.	Lot 97 DP 330144, Pt Section 217 TN of Fitzherbert (Johnstone and Aokautere Drives)	Proposed Road Extension - Johnstone Drive (Johnstone Drive to Aokautere Drive and cul de sac)	Palmerston North City Council	Residential	32	
81.	Pt Lots 6, 21 and 26 DP 2676, Pt Lot 15 DP 4945	Proposed Road Realignment – Fitzherbert East Road	Palmerston North City Council	Rural	13	
82.	Removed 1 June 2023					77 Akers Road
83.	Pt Subdivision 14 Sect 414 TN of PN, Section 1 SO 387527 (17 Stoney Creek Road, Whakarongo Primary School)	Education Purposes	Minister of Education	Rural	14	Conditions attached – refer to file 2696-3-14 (Part 1)



Site Reference Number	Legal Description and Location	Designated Purpose	Requiring Authority	Underlying Zoning	Planning Map Index	Further Details (e.g. source documents, duration period longer than 5 years)
84.	Lot 85, DP88421 (137 Ruapehu Drive)	Education Purposes	Minister of Education	Residential	32	
85.	Lot 1 DP 89587, Lots 3 & 4 DP 79382, Lots 1 and 2 DP 81647, Pt Secs 1800 and 1801 Town of Palmerston North, Sec 1805 Town of Palmerston North, Lot 60 DP 81646 and Lot 57 DP 81646 (Mangaone Stream Stopbanks (including stream channel) between Rangitikei Line and Pluto Place)	Flood Protection Purposes, including ongoing stopbank system maintenance and repair: Mangaone Stream stopbanks (including stream channel) between Rangitikei Line and Pluto Place	Manawatu Wanganui Regional Council	As shown on the Planning Maps	12, 19	Note: there is a secondary designation to the Rail Corridor designation of New Zealand Rail Corporation and the Airport Designation where Designation 85 conflicts with these. See site reference number 3 and number 88. Note: There is a condition relating to archaeological sites on this designation. Council File Reference 2696-3-2



Site Reference Number	Legal Description and Location	Designated Purpose	Requiring Authority	Underlying Zoning	Planning Map Index	Further Details (e.g. source documents, duration period longer than 5 years)
85. (continued) 85 (Cont.)	Lot 1, 2 and 3 DP 317738; Section 66 Ashhurst Suburban Section 90 Ashhurst	Flood Control Purposes including ongoing stopbank system maintenance and repair: (i) Stopbanking and	Manawatu Wanganui Regional Council	As shown on the Planning Maps: 4, 5, 9	4, 5, 9	Notice of Requirement Documents are attached in Appendix 5 – 15C Technical Reports (1).
	Suburban (Ashhurst Area)	timber flood walls, Ashhurst area: - Stopbanking on Section 66 Ashhurst Suburban and Section 90 Ashhurst Suburban. - Stopbanking and timber flood walls on Lot 1, 2 and 3 DP 317738.				One Plan Rule 17-15 requires resource consent for activities on stopbanks and on land between artificial waterways or the bed of a river, and 8 metres inland of the landward toe of the stopbank where such activities may affect the integrity and function of the City's flood protection. These activities include: the planting of trees and shrubs; new buildings or other structures, or extensions to existing buildings or structures; new fences; land disturbance including excavation and



Site Reference Number	Legal Description and Location	Designated Purpose	Requiring Authority	Underlying Zoning	Planning Map Index	Further Details (e.g. source documents, duration period longer than 5 years)
						deposition of clean-fill; and the upgrade, reconstruction, alteration, extension, removal or demolition of any structure maintained by the Regional Council for the purpose of flood control. If property owners propose to carry out any activity on a property that contains or is adjacent to a designated flood protection asset it is recommended that they first contact the Manawatu-Wanganui Regional Council to confirm any consent requirements.
85. (continued)	Lot 1 DP 69849, Lot 2 DP 82306; Lots 1 and 2 DP 69849; Lot 2 DP 82306, Lot 2 DP 378955, Lots 1 and 2 DP 309232,			As shown on the Planning Maps: 6, 12	6, 12	Notice of Requirement Documents are attached in Appendix 5 – 15C Technical Reports (1). One Plan Rule 17-15 requires resource



Site Reference Number	Legal Description and Location	Designated Purpose	Requiring Authority	Underlying Zoning	Planning Map Index	Further Details (e.g. source documents, duration period longer than 5 years)
	Sections 1515 and 1516 Town of Bunnythorpe (Mangaone Stream from Kairanga Bunnythorpe Road (by the Roberts Line Spillway) to Setters Line)	true right bank of the Mangaone Stream, on Lot 1 DP 69849 and Lot 2 DP 82306 - 450 metres of stopbanks along the true left bank immediately upstream of Setters Line, on Lots 1 and 2 DP 69849 - Stopbanking along the true right bank of Mangaone Stream to Derby Creek and along the true right bank of Derby Creek to Kairanga-Bunnythorpe Road, on Lot 2 DP 82306, Lots 2 and 3 DP 378955, Lot 3 DP 37895, Lots 1 and 2 DP 309232, Sections 1515 and 1516 Town of Bunnythorpe.				consent for activities on stopbanks and on land between artificial waterways or the bed of a river, and 8 metres inland of the landward toe of the stopbank where such activities may affect the integrity and function of the City's flood protection. These activities include: the planting of trees and shrubs; new buildings or other structures, or extensions to existing buildings or structures; new fences; land disturbance including excavation and deposition of clean-fill; and the upgrade, reconstruction, alteration, extension, removal or demolition of any structure maintained by the



Site Reference Number	Legal Description and Location	Designated Purpose	Requiring Authority	Underlying Zoning	Planning Map Index	Further Details (e.g. source documents, duration period longer than 5 years)
						Regional Council for the purpose of flood control. If property owners propose to carry out any activity on a property that contains or is adjacent to a designated flood protection asset it is recommended that they first contact the Manawatu-Wanganui Regional Council to confirm any consent requirements.
85. (continued)	Lot 2 DP 32009, Lot 1 and 2 DP 359704, Lot 1 DP 44872 (Mangaone Stream from Pluto Place to Milson Line) Lot 2 DP 81319, Lot 2 DP 77499, Lot 3 and 4 DP 78918	<ul> <li>(iii) Stopbanking on both banks of the Mangaone Stream from Pluto Place to Milson Line.</li> <li>(iv) Stopbanking on both the true right bank of the Airport Stream on Lot 2 DP 81319, Lot 2 DP 77499 and Lot 3 and 4 DP 78918; and on the true left bank of the Airport Stream on Lot 2 DP 81319.</li> </ul>		As shown on the Planning Map: 12	12	Notice of Requirement Documents are attached in Appendix 5 – 15C Technical Reports (1). One Plan Rule 17-15 requires resource consent for activities on stopbanks and on land between artificial waterways or the bed of a river, and 8 metres inland of the landward toe of the



Site Reference Number	Legal Description and Location	Designated Purpose	Requiring Authority	Underlying Zoning	Planning Map Index	Further Details (e.g. source documents, duration period longer than 5 years)
	(Airport Stream) Pt Sec 553 Town of Palmerston North (Mangaone Stream Crossing at Rangitikei Line) Lots 8 and 9 DP 15233 (Flygers Line)	<ul> <li>(v) Stopbank on the true right bank of the Mangaone Stream, at the intersection with Rangitikei Line on Pt Sec 553 Town of Palmerston North.</li> <li>(vi) Stopbank along the true left of the Flygers Line Floodway on Lots 8 and 9 DP 15233.</li> </ul>				stopbank where such activities may affect the integrity and function of the City's flood protection. These activities include: the planting of trees and shrubs; new buildings or other structures, or extensions to existing buildings or structures; new fences; land disturbance including excavation and deposition of clean-fill; and the upgrade, reconstruction, alteration, extension, removal or demolition of any structure maintained by the Regional Council for the purpose of flood control. If property owners propose to carry out any activity on a property that contains or is adjacent



Site Reference Number	Legal Description and Location	Designated Purpose	Requiring Authority	Underlying Zoning	Planning Map Index	(if longer than 5 years and not given effect to)	Further Details (e.g. source documents, duration period longer than 5 years)
							to a designated flood protection asset it is recommended that they first contact the Manawatu-Wanganui Regional Council to confirm any consent requirements.
85. (continued)	Lot 3 DP 77513, Lot 3 DP 3523, Lot 2 DP 389924, Lots 6 and 7 DP 57943; Lot 2 DP70709; Lots 1, 2, 3, 4 DP 57943; Lots 4, 5, 6, 7, 8, 9, 10, 11, 12 DP 51587; Lots 1, 2, 3 DP 51445; Lots 1, 2, 3, 4, 5, 6 DP 40932 (Benmore Avenue and adjoining rural lands)	(vii) Stopbank on rural land north of Benmore Avenue, Palmerston North on Lot 3 DP 77513, Lot 3 DP 3523, Lot 2 DP 389924; and over the rear boundary of adjacent properties on Benmore Avenue, being: Lots 6 and 7 DP 57943; Lot 2 DP 70709; Lots 1, 2, 3 and 4 DP 57943; Lots 4, 5, 6, 7, 8, 9, 10, 11, 12 DP 51587; Lots 1, 2 and 3 DP 51445; Lots 1, 2, 3, 4, 5 and 6 DP 40932	Manawatu Wanganui Regional Council	As shown on the Planning Map: 19	19		Notice of Requirement Documents are attached in Appendix 5 – 15C Technical Reports (1). One Plan Rule 17-15 requires resource consent for activities on stopbanks and on land between artificial waterways or the bed of a river, and 8 metres inland of the landward toe of the stopbank where such activities may affect the integrity and function of the City's flood protection. These activities include: the planting



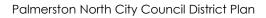
Site Reference Number	Legal Description and Location	Designated Purpose	Requiring Authority	Underlying Zoning	Planning Map Index	(if longer than 5 years and not given effect to)	Further Details (e.g. source documents, duration period longer than 5 years)
							of trees and shrubs; new buildings or other structures, or extensions to existing buildings or structures; new fences; land disturbance including excavation and deposition of clean-fill; and the upgrade, reconstruction, alteration, extension, removal or demolition of any structure maintained by the Regional Council for the purpose of flood control. If property owners propose to carry out any activity on a property that contains or is adjacent to a designated flood protection asset it is recommended that they first contact the Manawatu-Wanganui Regional Council to confirm any consent



Site Reference Number	Legal Description and Location	Designated Purpose	Requiring Authority	Underlying Zoning	Planning Map Index	(if longer than 5 years and not given effect to)	Further Details (e.g. source documents, duration period longer than 5 years)
							requirements.
85. (continued)	Lot 4 DP 88332 Lot 4 DP 88332, Lot	structure and Floodway:	Manawatu Wanganui Regional Council	As shown on the Planning Map: 12	12		Notice of Requirement Documents are attached in Appendix 5 – 15C Technical Reports (1).
	12 DP 573 and Lot 17 DP 573	true right ban of the Flygers Line Floodway on Lot 4 DP 88332, Lot 12 DP 573 and Lot 17 DP 573.					One Plan Rule 17-15 requires resource consent for activities on stopbanks and on land between artificial
	Lots 4 and 5 DP 88332, Lot 12 DP	- Stopbanks along the true left bank of the					waterways or the bed
	573 and Lots 8 and 9 DP 15233	Flygers Line Floodway on Lots 4 and 5 DP 88332, Lot 12 DP 573, Lots 8 and 9 DP 15233. - Flygers Line Floodway,					of a river, and 8 metres inland of the landward toe of the stopbank where such activities may affect the integrity and
	Lot 4 DP 88332, Lot 12 DP 573, Lot 4 DP 87337, Lot 2 DP 45291, Pt Sec 548 Town of Palmerston North, Pt Lot 1 DP	from the Spillway structure to Rangitikei Line on Lot 4 DP 88332, Lot 12 DP 573, Lot 4 DP 87337, Lot 2 DP 45291, Pt Sec 548 Town of Palmerston North, Pt Lot					function of the City's flood protection. These activities include: the planting of trees and shrubs; new buildings or other structures, or



Site Reference Number	Legal Description and Location	Designated Purpose	Requiring Authority	Underlying Zoning	Planning Map Index	Further Details (e.g. source documents, duration period longer than 5 years)
	3626, Lot 2 DP 3626, Lot 17 DP 573, Lots 6, 7, 8 and 9 DP 15233, Lots 6 and 7 DP 15233, Lots 1, 2, 3 DP 15232, Pt Lot 4 DP 15232, Lot 2 DP 16709, Lots 1 and 2 DP 29770, Pt Lots 3 and 4 DP 29770. (Flygers Line Floodway between Mangaone Stream and Rangitikei Line identified on Map 22.7 and Planning Maps)	1 DP 3626, Lot 2 DP 3626, Lot 17 DP 573, Lots 8 and 9 DP 15233, Lots 1, 2, 3 DP 15232, Pt Lot 4 DP 15232, Lot 2 DP 16709, Lots 1 and 2 DP 29770, Pt Lots 3 and 4 DP 29770.				extensions to existing buildings or structures; new fences; land disturbance including excavation and deposition of clean-fill; and the upgrade, reconstruction, alteration, extension, removal or demolition of any structure maintained by the Regional Council for the purpose of flood control. If property owners propose to carry out any activity on a property that contains or is adjacent to a designated flood protection asset it is recommended that they first contact the Manawatu-Wanganui Regional Council to confirm any consent requirements.
85. (continued)	Lot 2 DP 58233	(ix) Stopbank along the true left bank of the	Manawatu Wanganui Regional	As shown on the Planning Map:	30	Notice of Requirement Documents are





Site Reference Number	Legal Description and Location	Designated Purpose	Requiring Authority	Underlying Zoning	Planning Map Index	(if longer than 5 years and not given effect to)	Further Details (e.g. source documents, duration period longer than 5 years)
	(302 Shirriffs Road) Lot 2 DP 437961 and Pt Lot 27 DP 8486 (Mangaone Stream at the end of Te Wanaka Road)	Mangaone Stream on Lot 2 DP 58233 off Shirriffs Road, immediately to the south of the Kartsport Manawatu go kart track. (x) Stopbank on Lot 2 DP 437961 and Pt Lot 27 DP 8486 south of Te Wanaka Road	Council	30			attached in Appendix 5 – 15C Technical Reports (1). One Plan Rule 17-15 requires resource consent for activities on stopbanks and on land between artificial waterways or the bed of a river, and 8 metres inland of the landward toe of the stopbank where such activities may affect the integrity and function of the City's flood protection. These activities include: the planting of trees and shrubs; new buildings or other structures, or extensions to existing buildings or structures; new fences; land disturbance including excavation and deposition of clean-fill; and the upgrade,



Site Reference Number	Legal Description and Location	Designated Purpose	Requiring Authority	Underlying Zoning	Planning Map Index	Further Details (e.g. source documents, duration period longer than 5 years)
						reconstruction, alteration, extension, removal or demolition of any structure maintained by the Regional Council for the purpose of flood control. If property owners propose to carry out any activity on a property that contains or is adjacent to a designated flood protection asset it is recommended that they first contact the Manawatu-Wanganui Regional Council to confirm any consent requirements.
86.	Section 201 TN of PN (165 Grey Street)	Education Purposes	Minister of Education	Institutional Zone	19	Condition attached – refer to file 2696-3-7 (Part 1)



Site Reference Number	Legal Description and Location	Designated Purpose	Requiring Authority	Underlying Zoning	Planning Map Index	Further Details (e.g. source documents, duration period longer than 5 years)
87.	Lot 2 DP 88946 and Pt Sec 860 and 862 TN of PN (396-408 Church Street)	Police Purposes	Minister of Police	Inner Business Zone	25	Condition attached and Memorandum of Agreement signed – refer to file 2696- 3-6
88.	Lots 1, 3 and 4 DP 87337, Lot 2 DP 45291, Lot 1 DP 27948, Lot 2 DP 77499, Lots 2 and 5 DP 81343, Lot 1 DP 88332, Lot 2 DP 359704 (300 Milson Line)	For the use of land for Airport Purposes, including: i. Provision for extended runway end safety areas which involve the closure and/or re- routing of a portion of Milson Line between Flygers Line and the northern corner of number 298 Milson Line and the	Palmerston North Airport Limited (PNAL).	Rural	12	Conditions attached – refer to file #1667171
88. (continued)		ii. An extension to the existing runway involving an extension from 1,902 metres up to 2,500 metres plus runway end safety area (RESA) provision; and				



Site Reference Number	Legal Description and Location	Designated Purpose	Requiring Authority	Underlying Zoning	Planning Map Index	Further Details (e.g. source documents, duration period longer than 5 years)
		<ul> <li>iii. The following associated Airport activities (including activities that are allowed by the applicable zoning of the District Plan):</li> <li>a. The use of the runway for airport operations (e.g. flight arrivals and departures, runway maintenance) but specifically excluding engine testing; and</li> <li>b. Airport navigational control and safety equipment at the Palmerston North International Airport in the Palmerston North City District Plan.</li> </ul>				
91.	Lot 4 DP 45100 (160 Keith Street)	Water Supply Services	Palmerston North City Council	Industrial	20	
92.	Lot 1 DP 74951 (Raymond Street, Bunnythorpe)	Water and Waste Services	Palmerston North City Council	Residential	2	



Site Reference Number	Legal Description and Location	Designated Purpose	Requiring Authority	Underlying Zoning	Planning Map Index	Further Details (e.g. source documents, duration period longer than 5 years)
93.	Road Reserve (Iti Street, Longburn)	Water Supply Services	Palmerston North City Council	Not applicable Road Reserve As shown on Planning Map 30	30	Notice of Requirement Documents are attached in Appendix 5 – 15C Technical Reports (1).
94.	Lots 2 and 4 DP 47914 (Te Ngaio Road, Bunnythorpe)	Water and Waste Services	Palmerston North City Council	Rural (Flood Prone Area)	2, 7	
95.	Sec 101, SO 33155 (Walkers Road, Longburn)	Water and Waste Services	Palmerston North City Council	Rural	30	
96.	Lots 1 and 2, DP 88028, Pt Lot 50 DP 526, Pt Sec 21 Karere District. (Carey Street, Longburn	Educational Purposes	Minister of Education	Residential	30	
97.	Lots 43-46 DP 217 (5 Baring Street, Bunnythorpe. Bunnythorpe Primary School and Teachers Residence)	Educational Purposes	Minister of Education	Residential	2	



Site Reference Number	Legal Description and Location	Designated Purpose		Underlying Zoning	Planning Map Index	Further Details (e.g. source documents, duration period longer than 5 years)
98.	Pt Sec 1576, Block IX Kairanga SD, Lot 4 DP 18892 (Kairanga Bunnythorpe Road, RD5, Palmerston North Kairanga Primary School)	Educational Purposes	Minister of Education	Rural (Flood Prone Area)	17, 18	
99.	Pt Lots 1 and 2 DP 7073 (Gillespies Line, Palmerston North)	Radio communication, Telecommunication & Ancillary Purposes and Land Uses	Radio New Zealand	Rural (Flood Prone Area)	18	
100.	Lot 1 DP 73010 (24a Campbell Road, Bunnythorpe)	Telecommunication and Radio Communication and Ancillary Purposes (Bunnythorpe Exchange)	Chorus NZ Ltd	Local Business	2	Subject to Conditions (see Attachment 5).



Site Reference Number	Legal Description and Location	Designated Purpose	Requiring Authority	Underlying Zoning	Planning Map Index	Further Details (e.g. source documents, duration period longer than 5 years)
101.	Lot 1 DP 76218, Lots 163-165 DP 217, Lot 33 DP 66580 (4, Redmayne Street, 28 Redmayne Street, 26-88 Dixons Line, Bunnythorpe)	Substation – Electricity Transmission and Telecommunications Networks (Bunnythorpe)	Transpower New Zealand Limited	Rural	2	
102.	Lot 1 DP 68867 (Saddle Road,	Gas Gate	PowerCo Limited	Rural	5	
103.	Lot 1 DP 59428 (Kelvin Grove Road, Palmerston North)	Electricity Substation	PowerCo	Rural	13	
104.	Lot 1 DP 89587 (Rangitikei Line (SH3), Palmerston North)	Gas Gate	PowerCo Limited	Rural (Flood Prone Area)	12, 19	



Site Reference Number	Legal Description and Location	Designated Purpose	• •	Underlying Zoning	Planning Map Index	Further Details (e.g. source documents, duration period longer than 5 years)
105.	Sec 1142 Town of Bunnythorpe (Maple Street, Bunnythorpe)	Cemetery (Bunnythorpe)	Palmerston North City Council	Recreation As shown on Planning Map 2	2	Notice of Requirement Documents are attached in Appendix 5 – 15C Technical Reports (1).
106.	Part section 268, Town of Palmerston North (SO 11712) 291 Turitea Rd Palmerston North	Aokautere Water Supply	PNCC	Rural	39	
107.	Lot 6 DP 517384 (in part) (100 Walkers Road Longburn Adventist College)	Educational Purposes	Minister of Education	Rural As shown on Planning Map 30	30	Notice of Requirement Documents are attached in Appendix 5 – 15C Technical Reports (1).



Site Reference Number	Legal Description and Location	Designated Purpose	Requiring Authority	Underlying Zoning	Planning Map Index		Further Details (e.g. source documents, duration period longer than 5 years)
108.	The corner of Linton Street and Ferguson Street, legally described as Section 3 SO 463408, Lot 2 DP 41527, Lot 1 DP 41527 and Lot 5 DP 3759		Powerco	Outer Business Zone	25		Subject to conditions (See OS6386683)
109	Part Section 189 Town of Fitzherbert (WN53C/243) and Section 190 Town of Fitzherbert (WN39B/633) (Cubeside Road, Turitea)	Education Purposes	Minister of Education	Institutional Zone	31	10	Subject to conditions (See OS12781760)



Site Reference Number	Legal Description and Location	Designated Purpose	Requiring Authority	Underlying Zoning	Planning Map Index	Further Details (e.g. source documents, duration period longer than 5 years)
110	Lots 1 and 2 DP 420288 (Fitzherbert East Road), Lot 1 DP 44056 (1182- 1192 Fitzherbert East Road) Hydro Parcel at beginning of Gorge, Sec 1 SBDN X Manchester Dist, Parahaki, Sec 419, 420 and 439 TN Fitzherbert, (Napier Rd Ashhurst) Lot 2 DP 440506 (1590-1614 Napier Rd, Ashhurst) Lot 50 DP 185, Sec		New Zealand Transport Agency	Rural Zone	10, 16	Subject to conditions (see OS 14282432)
111	2 DP 12501 - Section 1663 Town of Bunnythorpe - Part Section 1655 Town of Bunnythorpe. (19 Mohaka Place)	Oranga Tamariki Residence	Ministry for Children	Industrial	13	Yes – refer to designation purpose and conditions in Attachment 5
112	1100,1095, 1295,	Construction and operation of an intermodal rail and freight hub	KiwiRail Holdings Ltd	North East Industrial and Rural		See DP Vol 2 Section D for conditions



Siłe Reference Number	Legal Description and Location	Designated Purpose	Requiring Authority	Underlying Zoning	Planning Map Index	Further Details (e.g. source documents, duration period longer than 5 years)
112 (Cont.)	1192, 1108, 1212,	Construction and operation of an intermodal rail and freight hub	KiwiRail Holdings Ltd	North East Industrial and Rural		See DP Vol 2 Section D for conditions



Site Reference Number	Legal Description and Location	Designated Purpose	Requiring Authority	Underlying Zoning	Planning Map Index	Further Details (e.g. source documents, duration period longer than 5 years)
112 (Cont.)	1323, 1183, 1205,	Construction and operation of an intermodal rail and freight hub	KiwiRail Holdings Ltd	North East Industrial and Rural		See DP Vol 2 Section D for conditions



Site Reference Number	Legal Description and Location	Designated Purpose	Requiring Authority	Underlying Zoning	Planning Map Index	Further Details (e.g. source documents, duration period longer than 5 years)
112 (Cont.)	Lot 1 DP $31927$ Lot 2 DP $89295$ Lot 1 DP $87151$ Lot 2 DP $81725$ Lot 1 DP $82057$ Lot 1 DP $89093$ Lot 2 DP $31092$ Lot 1 DP $89157$ Lot 1 DP $74613$ Lot 1 DP $74613$ Lot 1 DP $31092$ Lot 2 DP $69782$ Lot 2 DP $69782$ Lot 2 DP $69782$ Lot 5 DP $47914$ Lot 3 DP $89295$ Lot 1 DP $87752$ Lot 1 DP $304361$ Lot 3 DP $304361$ Lot 3 DP $304361$ Lot 2 DP $306869$ Lot 2 DP $306718$ Lot 1 DP $403746$ Sec 1 SO $414834$ Lot 1 DP $451268$ Lot 3 DP $451268$ Lot 3 DP $451268$ Lot 4 DP $451268$	Construction and operation of an intermodal rail and freight hub	KiwiRail Holdings Ltd	North East Industrial and Rural		See DP Vol 2 Section D for conditions



Site Reference Number	Legal Description and Location	Designated Purpose	Requiring Authority	Underlying Zoning	Planning Map Index	Further Details (e.g. source documents, duration period longer than 5 years)
112 (Cont.)	Lot 1 DP 477726 Lot 2 DP 477726 Lot 3 DP 477726 Lot 4 DP 477726 Lot 1 DP 524511 Lot 2 DP 524511 Sec 1 SO 536786 Sec 2 SO 536786 Sec 3 SO 536786 Sec 4 SO 536786 Lot 1 DP 518316 West of Railway Road, between Palmerston North and Bunnythorpe.	Construction and operation of an intermodal rail and freight hub	KiwiRail Holdings Ltd	North East Industrial and Rural		See DP Vol 2 Section D for conditions
113	Lot 2 DP 484516 Lot 694 DP 500578 Lot 695 DP 509873 Lot 1102 DP 519561 52 Johnstone Drive	New Road Connection	Palmerston North City Council	Residential		Oasis 15214454



### Attachment 1 Linton Military Camp

Linton Military Camp located at Camp Road comprising approximately 330.8979 hectares and described as follows:

Part Rural Section 172, Township of Fitzherbert, Part Kairanga No 2, Part Section A Kairanga Native Reserve, Part Rural Section 167, Township of Fitzherbert, Part Rural Section 168, Township of Fitzherbert, Part old bed Kahuterawa Stream, Part Section B, Kairanga Native Reserve, situated in Block XIV, Kairanga Survey District.

Part Rural Section 2, and Part Rural Section 3, situated in Block XIV, Kairanga Survey District. Parts Kairanga D, E and F, situated in Block XIV, Kairanga Survey District.

Parts Rural Sections 9 and 10, Township of Fitzherbert, situated in Block XIV, Kairanga Survey District.

Part subdivisions C, D, E and F of the Kairanga Block Balance of certificate of title, Volume 280 folio 200, Wellington Land Registry.

Part Section 172, Town of Fitzherbert Balance certificate of title, Volume 224 folio 43, Wellington Land Registry.

Section 437, Town of Fitzherbert, situated in Block XIV, Kairanga Survey District.



# Attachment 2 State Highway Designations

## 2.1 STATE HIGHWAY 3

Rangitikei Line	from City boundary to the intersection with Tremaine Avenue
Rangitikei Street	from the intersection with Tremaine Avenue to the intersection with Grey
Grey Street	from the intersection with Rangitikei Street and Walding Street to the intersection with Princess Street
Princess Street	from the intersection with Grey Street to the intersection with Main
Main Street	from the intersection with Princess Street to the intersection with Upper
Napier Road	from the intersection with Main Street and Upper Main Street to the City

#### 2.2 STATE HIGHWAY 56

Pioneer Highway	from the intersection with Maxwells Line to the City Boundary (intersection of Shirriffs Road, Pioneer Highway and Rongotea Road)	
-----------------	-----------------------------------------------------------------------------------------------------------------------------------------	--

## 2.3 STATE HIGHWAY 57

Tennant Drive	from City Boundary to intersection with Kahuterawa Road
Old West Road	from intersection with Kahuterawa Road to intersection with Turitea
Turitea Road	from intersection with Old West Road to intersection with Aokautere
Aokautere Drive	from intersection with Turitea Road to Fitzherbert East Road and Pahiatua
Fitzherbert East Road	from Pahiatua Track to intersection with State Highway 3 near

#### 2.4 STATE HIGHWAY 54

Kairanga - Bunnythorpe Road and Milson Line	from the intersection of Rangitikei Line and Kairanga-Bunnythorpe Road to the intersection of Kairanga-Bunnythorpe Road and Milson Line.
------------------------------------------------	------------------------------------------------------------------------------------------------------------------------------------------------

# 2.5 DESIGNATION ALTERATIONS

State Highway 3 and 56	for details on alterations to these designations since the Plan
	became operative in December 2000, please refer to
	Attachment 2A



# Attachment 2A:

# Alteration of Designation #15 State Highway 3 at the Intersection of Rangitikei St and Grey St

Alteration of Designation #15 State Highway 3 at the Intersection of Rangitikei St and Grey St



This map is for diagramatic purposes. Check the Certificate of Title for exact measurements.



Land taken for State Highway purposes.

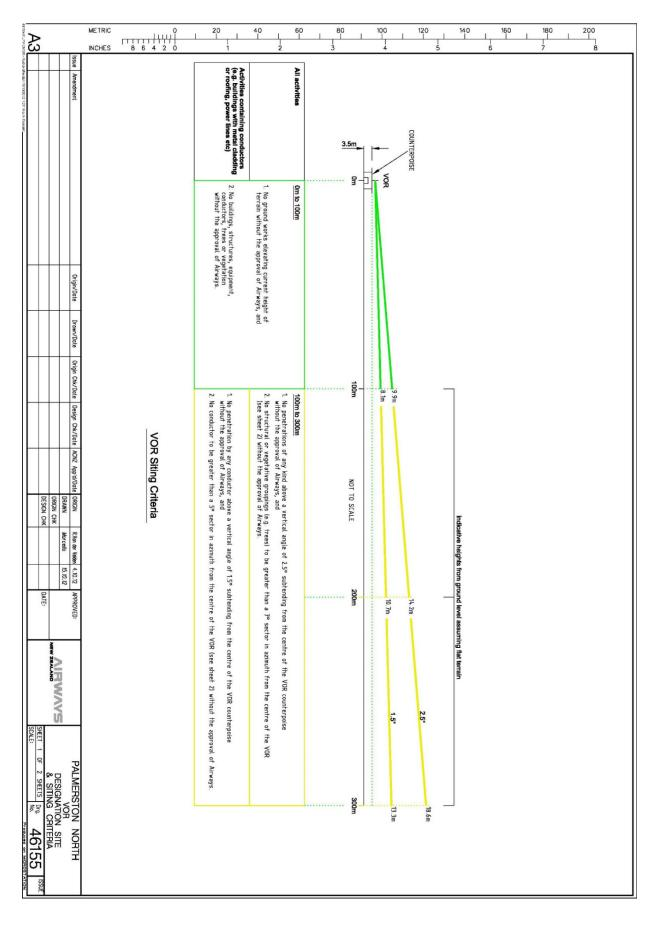


Map Production: LandInfo

City Corporate P.N.C.C. Sep 2003

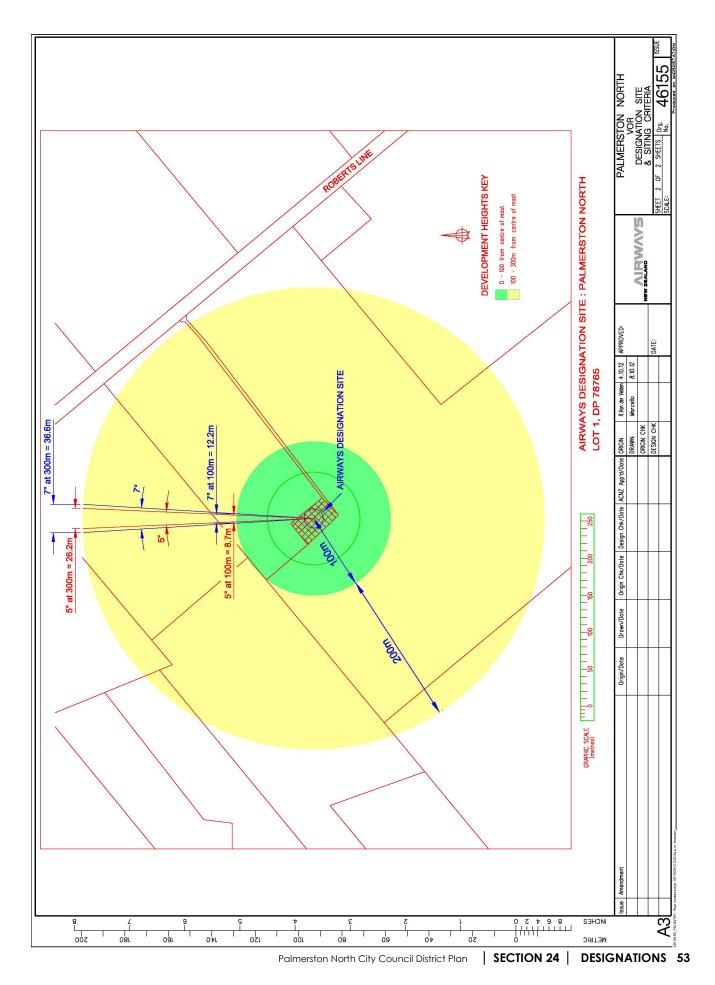


# Attachment 3: Air Designation Profile





# Attachment 3A: Extent of Air Designation





## Attachment 3B Conditions – Air Space Designation

- a. No person is permitted to erect, plant, permit or suffer any building, structure, equipment, conductor, tree or vegetation of a height or width greater than specified within the prescribed radius bands shown on the plan and diagram No. 46155 (Sheet 1 and 2) annexed without obtaining the prior written approval of Airways.
- b. Airways may only withhold its approval on the basis that the proposed activity may interfere with the effective operation of the VOR as part of the air traffic control network and instrument approach system for the Palmerston North International Airport.



# Attachment 4: Conditions – Chorus/Telecom Designations

Site Name	Current Underlying Zone	Conditions
Ashhurst	Residential	Height – Masts and Antennas
Exchange		<ol> <li>The height of any mast and associated antennas (excluding any lightning rod) shall not exceed 15m.</li> </ol>
Kelvin Grove Exchange Cloverlea		Except this shall not restrict the maintenance, upgrading and addition of aerials and antennas on the existing lattice tower at the Turitea Road Exchange and Radio Station where it infringes this condition provided there is no additional exceedance of the existing height
Exchange		of that mast.
Turitea Road Exchange		2. Any new mast and associated antennas shall comply with the relevant height in relation to boundary controls from adjoining residential boundaries as included in the Palmerston North City District Plan as at the 4 July 2012.
and Radio Station		3. Antennas mounted on the roof of buildings shall not extend more than 3m above the maximum height of the roof of any existing building.
		Buildings
		<ol> <li>Any buildings, excluding masts, exhaust flues, antennas and air conditioning equipment shall be contained within the following building envelope:</li> </ol>
		Height 9m
		Front yard setback 3m
		Except this shall not restrict the maintenance, upgrading and replacement of any existing building where it infringes this condition provided there is no additional exceedance of the standards with this condition.
		Height in relation to boundary – shall comply with the relevant height in relation to boundary controls from adjoining residential boundaries as included in the Palmerston North City District Plan as at the 4 July 2012.
		Noise
		5. Any new noise generating equipment (excluding any electricity alternator required for emergency backup power generation) shall not exceed the following noise limits:
		At the boundary of the site with any Residential Zoned land:
		7am – 10pm: 50dBA L <sub>eq</sub>
		10pm – 7am: 40dBA L <sub>eq</sub>
		10pm – 7am: 70dBA L <sub>max</sub>



Site Name	Current Underlying Zone	Conditions
		6. Where existing site noise already exceeds the levels in condition 5 above, that any new noise generating equipment (excluding any engine alternator required for emergency backup power generation and/or load shedding) shall cumulatively in combination with any other noise generating equipment on the site not result in any increase in existing noise levels received at any other property boundary. A noise assessment may need to be submitted as part of any outline plan (depending on circumstances) to confirm the existing noise levels and predicted new noise levels to confirm compliance with this condition.
		7. For any new engine alternator required for emergency backup power generation and/or load shedding that exceeds the noise limits in condition 5, an outline plan shall be required which demonstrates how the equipment and any mitigation is the best practicable option (BPO) to ensure that noise levels do not exceed a reasonable level.
		Radiofrequency Fields
		8. Any equipment transmitting radiofrequency energy shall comply with the exposure levels stated in New Zealand Standard NZS2772.1:1999.1 at all times.
		Outline Plan of Works
		9. That no Outline Plan shall not be required for any internal building works that do not result in any increases in noise emissions, or for the replacement of any antennas with antennas of similar size provided that there is no overall increase in the overall height of the facility.
Palmerston	Inner	Height – Masts and Antennas
North Exchange	Business	<ol> <li>The height of any mast and associated antennas (excluding any lightning rod) shall not exceed 20m.</li> </ol>
		2. Antennas mounted on the roof of buildings shall not extend more than 5m above the maximum height of the roof of any existing building.
		Buildings
		<ol> <li>Any buildings, excluding masts, exhaust flues, antennas and air conditioning equipment shall be contained within the following building envelope:</li> </ol>
		Height 9m
		Except this shall not restrict the maintenance, upgrading and replacement of any existing building where it infringes this condition provided there is no additional exceedance of the standards with this condition.



Site Name	Current Underlying Zone	Conditions
		Noise
		<ol> <li>Any new noise generating equipment (excluding any electricity alternator required for emergency backup power generation) shall not exceed the following noise limits at the site boundaries (excluding the road):</li> </ol>
		At any time on any day: 65dBA $L_{\rm eq}$ and 90 dBA $L_{\rm max}$
		5. Where existing site noise already exceeds the levels in condition 4 above, that any new noise generating equipment (excluding any engine alternator required for emergency backup power generation and/or load shedding) shall cumulatively in combination with any other noise generating equipment on the site not result in any increase in existing noise levels received at any other property boundary. A noise assessment may need to be submitted as part of any outline plan (depending on circumstances) to confirm the existing noise levels and predicted new noise levels to confirm compliance with this condition.
		6. For any new engine alternator required for emergency backup power generation and/or load shedding that exceeds the noise limits in condition 5, an outline plan shall be required which demonstrates how the equipment and any mitigation is the best practicable option (BPO) to ensure that noise levels do not exceed a reasonable level.
		Radiofrequency Fields
		7. Any equipment transmitting radiofrequency energy shall comply with the exposure levels stated in New Zealand Standard NZS2772.1:1999.1 at all times.
		Outline Plan of Works
		8. That no Outline Plan shall not be required for any internal building works that do not result in any increases in noise emissions, or for the replacement of any antennas with antennas of similar size provided that there is no overall increase in the overall height of the facility.

#### Palmerston North City Council District Plan



Site Name	Current Underlying Zone	Conditions
John F	Industrial	Height – Masts and Antennas
Kennedy Exchang e		<ol> <li>The height of any mast and associated antennas (excluding any lightning rod) shall not exceed 25m.</li> </ol>
		2. Antennas mounted on the roof of buildings shall not extend more than 5m above the maximum height of the roof of any existing building.
		Buildings
		<ol> <li>Any buildings, excluding masts, exhaust flues, antennas and air conditioning equipment shall be contained within the following building envelope:</li> </ol>
		Height 9m
		Except this shall not restrict the maintenance, upgrading and replacement of any existing building where it infringes this condition provided there is no additional exceedance of the standards with this condition.
		Noise
		<ol> <li>Any new noise generating equipment (excluding any engine alternator required for emergency backup power generation) shall not exceed the following noise limits at the site boundaries (excluding the road):</li> </ol>
		At any time on any day: 65dBA $L_eq$ and 90 dBA $L_max$
		5. Where existing site noise already exceeds the levels in condition 4 above, that any new noise generating equipment (excluding any engine alternator required for emergency backup power generation and/or load shedding) shall cumulatively in combination with any other noise generating equipment on the site not result in any increase in existing noise levels received at any other property boundary. A noise assessment may need to be submitted as part of any outline plan (depending on circumstances) to confirm the existing noise levels and predicted new noise levels to confirm compliance with this condition.
		6. For any new engine alternator required for emergency backup power generation and/or load shedding that exceeds the noise limits in condition 4, an outline plan shall be required which demonstrates how the equipment and any mitigation is the best practicable option (BPO) to ensure that noise levels do not exceed a reasonable level.



Site Name	Current Underlying Zone	Conditions
		Radiofrequency Fields
		7. Any equipment transmitting radiofrequency energy shall comply with the exposure levels stated in New Zealand Standard NZS2772.1:1999.1 at all times.
		Outline Plan of Works
		8. That no Outline Plan shall not be required for any internal building works that do not result in any increases in noise emissions, or for the replacement of any antennas with antennas of similar size provided that there is no overall increase in the overall height of the facility.
Bunnythorpe Exchange	Local Business	Height – Masts and Antennas
exchange	DOSILIESS	1. The height of any mast and associated antennas (excluding and lightning rod) shall not exceed 20m.
		2. Any new mast and associated antennas shall comply with the relevant height in relation to boundary controls from any adjoining residential zone boundaries as included in the Palmerston North City District Plan as at the 4 July 2012.
		3. Antennas mounted on the roof of any building shall not exceed more than 5m above the maximum height of the roof of the existing building.
		Buildings
		4. Any buildings, excluding masts, exhaust flues, antennas and air conditioning equipment shall be contained within the following building envelope:
		Height – 9m
		Height in relation to boundary – shall comply with the relevant height in relation to boundary controls from any adjoining residential zone boundaries as included in the Palmerston North City District Plan as at 4 July 2012.
		Noise
		<ol> <li>Any new noise generating equipment (excluding any electricity alternator required for emergency backup power generation) shall not exceed the following noise limits:</li> </ol>
		At the boundary of the site with any Residential zoned land:
		7am – 10pm: 50dBA L <sub>eq</sub>
		10pm – 7am: 40dBA, L <sub>eq</sub>
		10pm – 7am: 70dBA, L <sub>max</sub>
		6. Where existing site noise already exceeds the levels in Palmerston North City Council District Plan   SECTION 24   DESIGNATIONS 5



Site Name	Current Underlying Zone	Conditions		
		condition 5 above, that any new noise generating equipment (excluding any engine alternator required for emergency backup power generation and/or load shedding) shall cumulatively in combination with any other noise generating equipment on the site not result in any increase in existing noise levels received at any other property boundary. A noise assessment may need to be submitted as part of any outline plan (depending on circumstances) to confirm compliance with this condition.		
		7. For any new engine alternator required for emergency backup power generation and/or load shedding that exceeds the noise limits in condition 5, an outline plan shall be required which demonstrates how the equipment and any mitigation is the best practicable option (BPO) to ensure that noise levels do not exceed a reasonable level.		
		Radiofrequency Fields		
		8. Any equipment transmitting radiofrequency energy shall comply with the exposure levels stated in New Zealand Standard NZS2772.1:1999.1 at all times.		
		Outline Plan of Works		
		9. That no Outline Plan shall be required for any internal building works that do not result in any increases in noise emissions, or for the replacement of any antennas with antennas of a similar size provided that there is no overall increase in the height of the		



# Attachment 5: Purpose and Conditions for Oranga Tamariki Residence (Te Au rere a te Tonga) Designation

#### Purpose:

Oranga Tamaiki Residence

An Oranga Tamariki residence operated to fulfil the current and future obligations and duties of the Chief Executive of Oranga Tamariki – Ministry for Children for youth justice and certain adult jurisdiction reasons, including for:

- a. The placement of children/tamariki and young persons/rangatahi for the purpose of providing care (including secure care), protection, control, treatment and transitional services; and
- b. Ancillary educational, recreational, rehabilitative, administrative, visitor accommodation, cultural and transitional facilities; and
- c. Activities consistent with and ancillary to the establishment, operation and maintenance of the residence, including buildings, fixed plant and service infrastructure, fencing, landscaping, earthworks, outdoor recreation areas, shared services, access and parking.

#### Condition

Any habitable room in a new building constructed after 18 December 2010, shall be protected from noise arising from outside the building by ensuring the external sound insulation level achieves the following minimum performance standard:

DnT,w + Ctr > 35 dB

Compliance with this performance standard shall be achieved by ensuring habitable rooms in new buildings are designed and constructed in a manner that accords with an acoustic design certificate signed by a suitably qualified acoustic engineer stating the design as proposed will achieve compliance with the above performance standard.



# Table 2: Schedule of Heritage Orders

Site	Legal Description	Nature of Protecte	Heritage Authority	Zoning	Duration (if longer than 5 years and not given effect to)	Details
Α.	Lot 2 DP 48678 615 Featherston Street	Building - Hoffman Kiln	Heritage New Zealand Antrim House 63 Boulcott Street Wellington	Industrial		The kiln, which was built in about 1918 and used until 1959 is a fine example of industrial architecture. The structure known as the Hoffman Oblong Continuous Kiln, together with its associated land, shall not be demolished, altered or extended without the prior written consent of the New Zealand Historic Places Trust. The order does not apply to the other buildings or structures situated on the land, although it does include the land in total. Therefore, no use or uses should be undertaken that would in any way prejudice the Kiln.