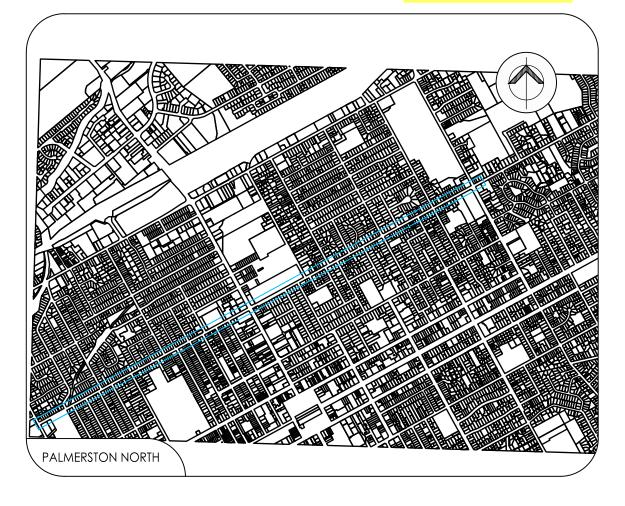
PALMY PLAN NUMBER 6365 FEATHERSTON STREET CYCLEWAY DETAILED DESIGN

NOT FOR CONSTRUCTION

111513

SHEET	DRAWING TITLE	REVIEW					
G01	COVER SHEET	Α					
G02	DRAWING REGISTER	Α					
C10	EXISTING TOPO	Α					
C30	ROAD LAYOUT PLANS	Α					
C80	VEHICLE TRACKING	Α					
C100	VISIBILITY PLANS	Α					
		24 08 23					



FOR COMMENT ONLY

HEET	DRAWING TITLE		R	EV	ΊΕ	W	
G01	COVER SHEET	A					
G02	DRAWING REGISTER	A					
C10	EXISTING TOPO - SHEET ONE OF ELEVEN	A					
C11	EXISTING TOPO -SHEET TWO OF ELEVEN	A					
C12	EXISTING TOPO - SHEET THREE OF ELEVEN	A					
C13	EXISTING TOPO - SHEET FOUR OF ELEVEN	A					
C14	EXISTING TOPO - SHEET FIVE OF ELEVEN	A					
C15	EXISTING TOPO - SHEET SIX OF ELEVEN	A					
C16	EXISTING TOPO - SHEET SEVEN OF ELEVEN	A					
C17	EXISTING TOPO - SHEET EIGHT OF ELEVEN	A					
C18	EXISTING TOPO - SHEET NINE OF ELEVEN	A					
C19	EXISTING TOPO - SHEET TEN OF ELEVEN	A					
C20	EXISTING TOPO - SHEET ELEVEN OF ELEVEN	A					
C30	ROAD LAYOUT PLANS - SHEET ONE OF ELEVEN	А					
C31	ROAD LAYOUT PLANS - SHEET TWO OF ELEVEN	A					
C32	ROAD LAYOUT PLANS - SHEET THREE OF ELEVEN	A					
C33	ROAD LAYOUT PLANS - SHEET FOUR OF ELEVEN	A					
C34	ROAD LAYOUT PLANS - SHEET FIVE OF ELEVEN	A					
C35	ROAD LAYOUT PLANS - SHEET SIX OF ELEVEN	A					
C36	ROAD LAYOUT PLANS - SHEET SEVEN OF ELEVEN	A					
C37	ROAD LAYOUT PLANS - SHEET EIGHT OF ELEVEN	A					
C38	ROAD LAYOUT PLANS - SHEET NINE OF ELEVEN	A					
C39	ROAD LAYOUT PLANS - SHEET TEN OF ELEVEN	A					
C40	ROAD LAYOUT PLANS - SHEET ELEVEN OF ELEVEN	A					
C80	VEHICLE TRACKING - SHEET ONE OF SIX	A					
C81	VEHICLE TRACKING - SHEET TWO OF SIX	A					
C82	VEHICLE TRACKING - SHEET THREE OF SIX	A					
C83	VEHICLE TRACKING - SHEET FOUR OF SIX	A					
C84	VEHICLE TRACKING - SHEET FIVE OF SIX	A					
C85	VEHICLE TRACKING - SHEET SIX OF SIX	A					
C100	VISIBILITY PLANS - SHEET ONE OF EIGHT	A					
C101	VISIBILITY PLANS - SHEET TWO OF EIGHT	A					
C102	VISIBILITY PLANS - SHEET THREE OF EIGHT	A	+				
C103	VISIBILITY PLANS - SHEET FOUR OF EIGHT	A	+				
C104		^A					
	VISIBILITY PLANS - SHEET FIVE OF EIGHT VISIBILITY PLANS - SHEET SIX OF EIGHT	A	+				
C105			-				
C106	VISIBILITY PLANS - SHEET SEVEN OF EIGHT	A	+				
C107	VISIBILITY PLANS - SHEET EIGHT OF EIGHT	A 24	+				
		08 23					

KEV	AMENDMENIS	INHAL	DAIL
Α	50% DES I GN	DG	24.08.23



JOB TITLE

FEATHERSTON STREET CYCLEWAY DETAILED DESIGN

DRAWING TITLE DRAWING REGISTER

	NAME	SIGNED	DATE		
DESIGNED	PM		24/08/23		
DES. REVIEW	GB		24/08/23		
DRAWN	KL		24/08/23		
DRW. CHECK	DG/PM		24/08/23		
APPROVED					
	E O D TEL	ID ED			

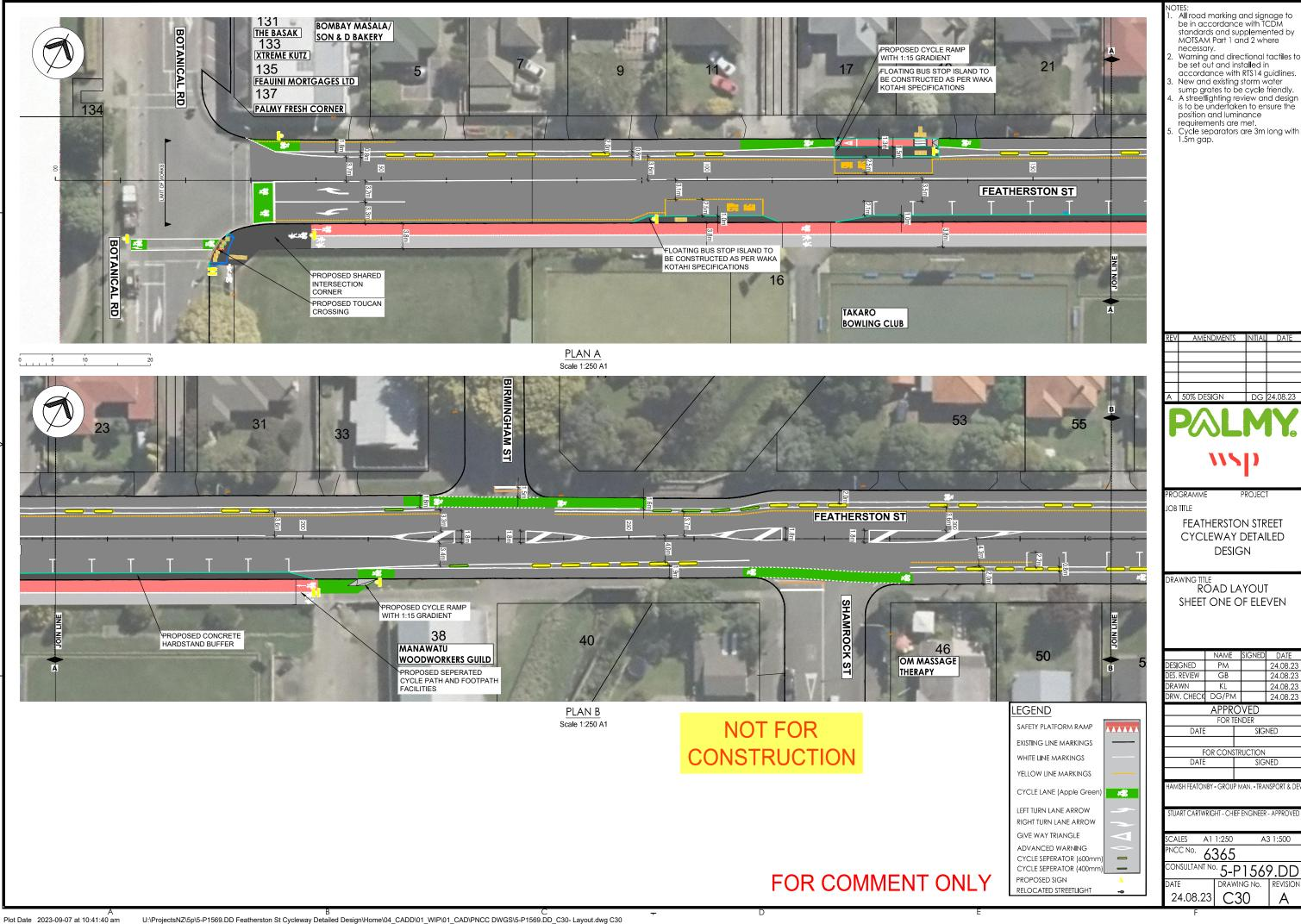
APPROVED				
FOR TENDER				
DATE	SIGNED			
FOR CONSTRUCTION				
DATE	SIGNED			

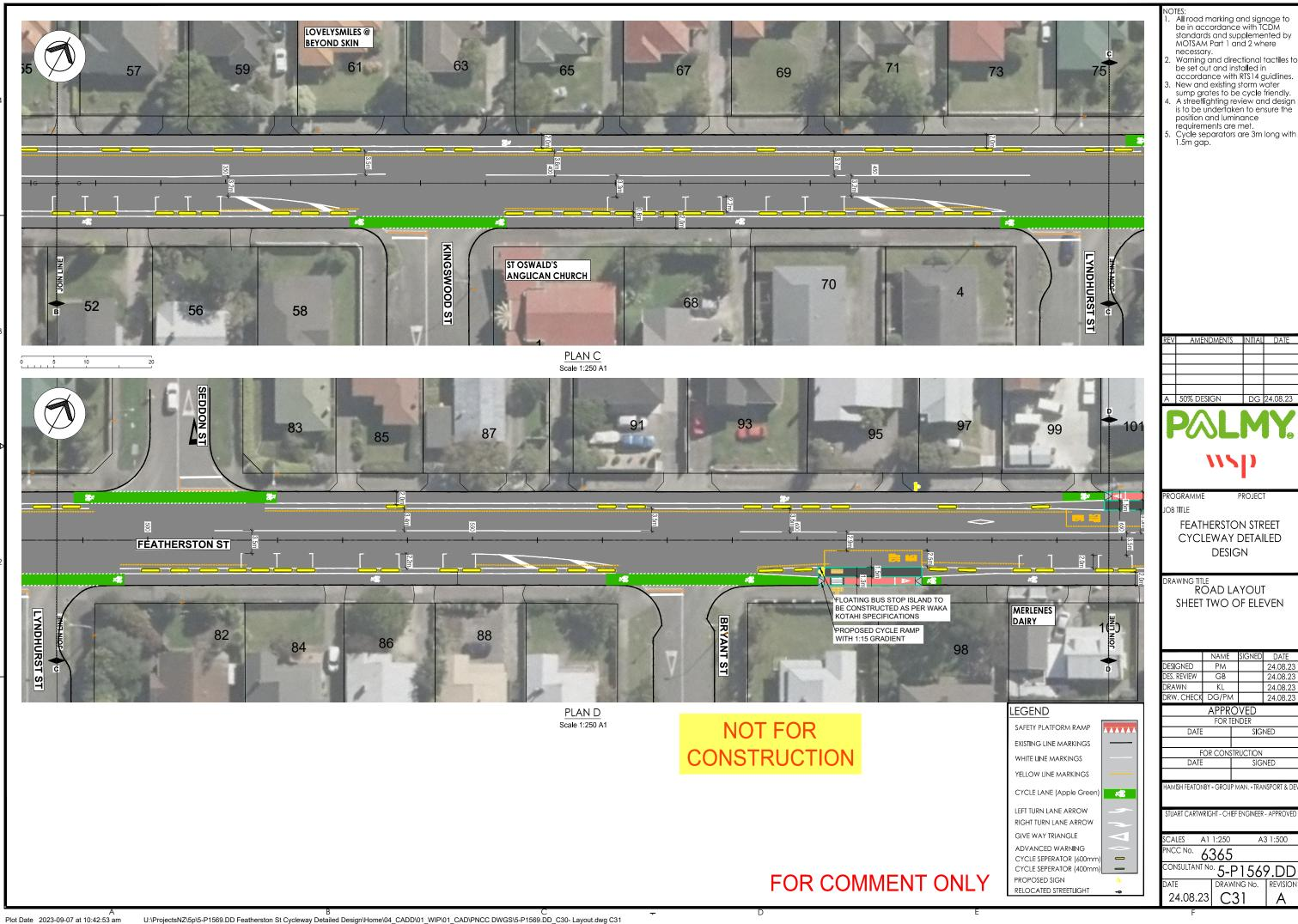
IAMISH FEATONBY - GROUP MAN. - TRANSPORT & DE

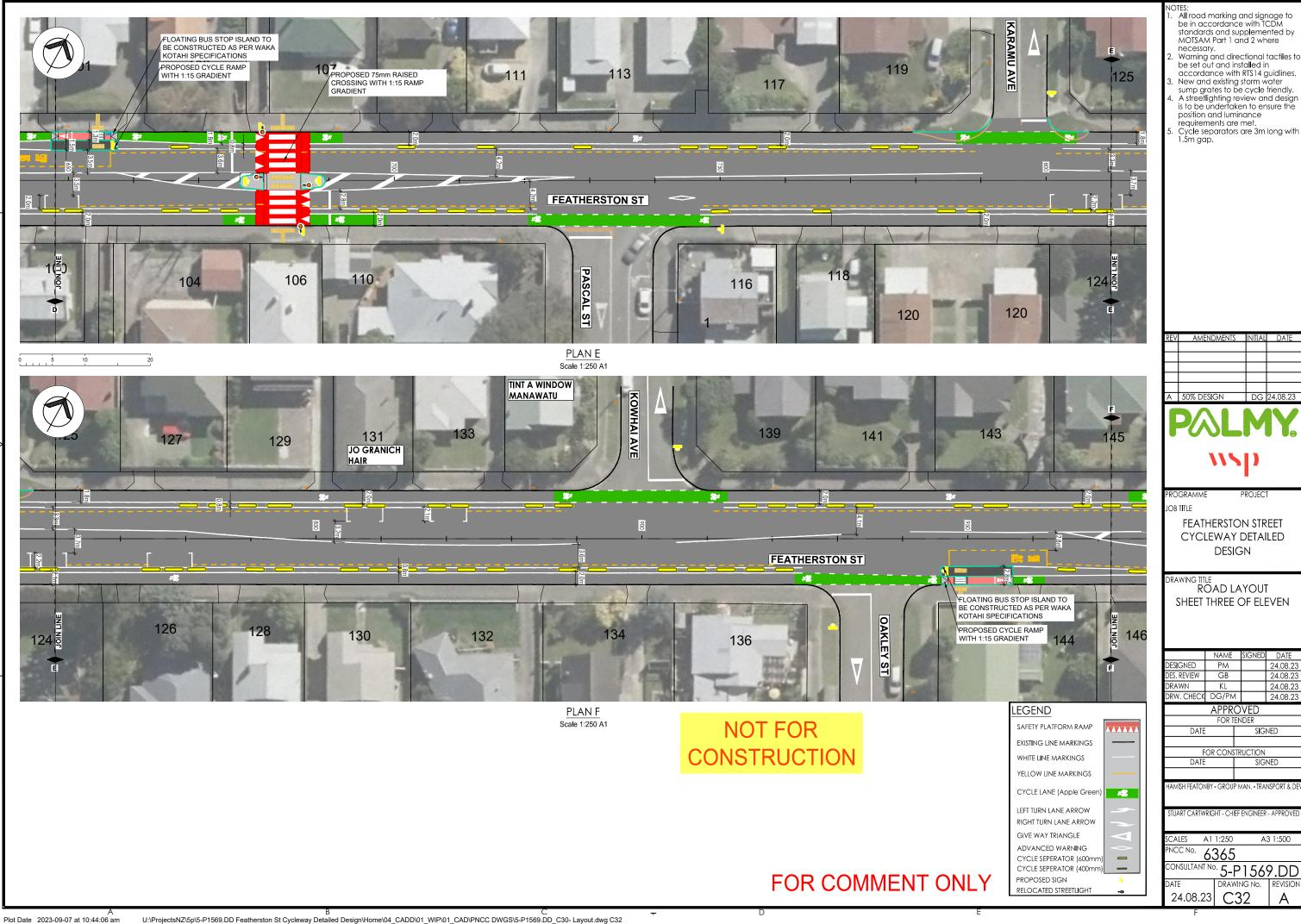
SCALES A1 1:250 A3 1:500
PNCC NO. 6365
CONSULTANT NO. 5-P1569.DD
DATE DRAWING NO. REVISION

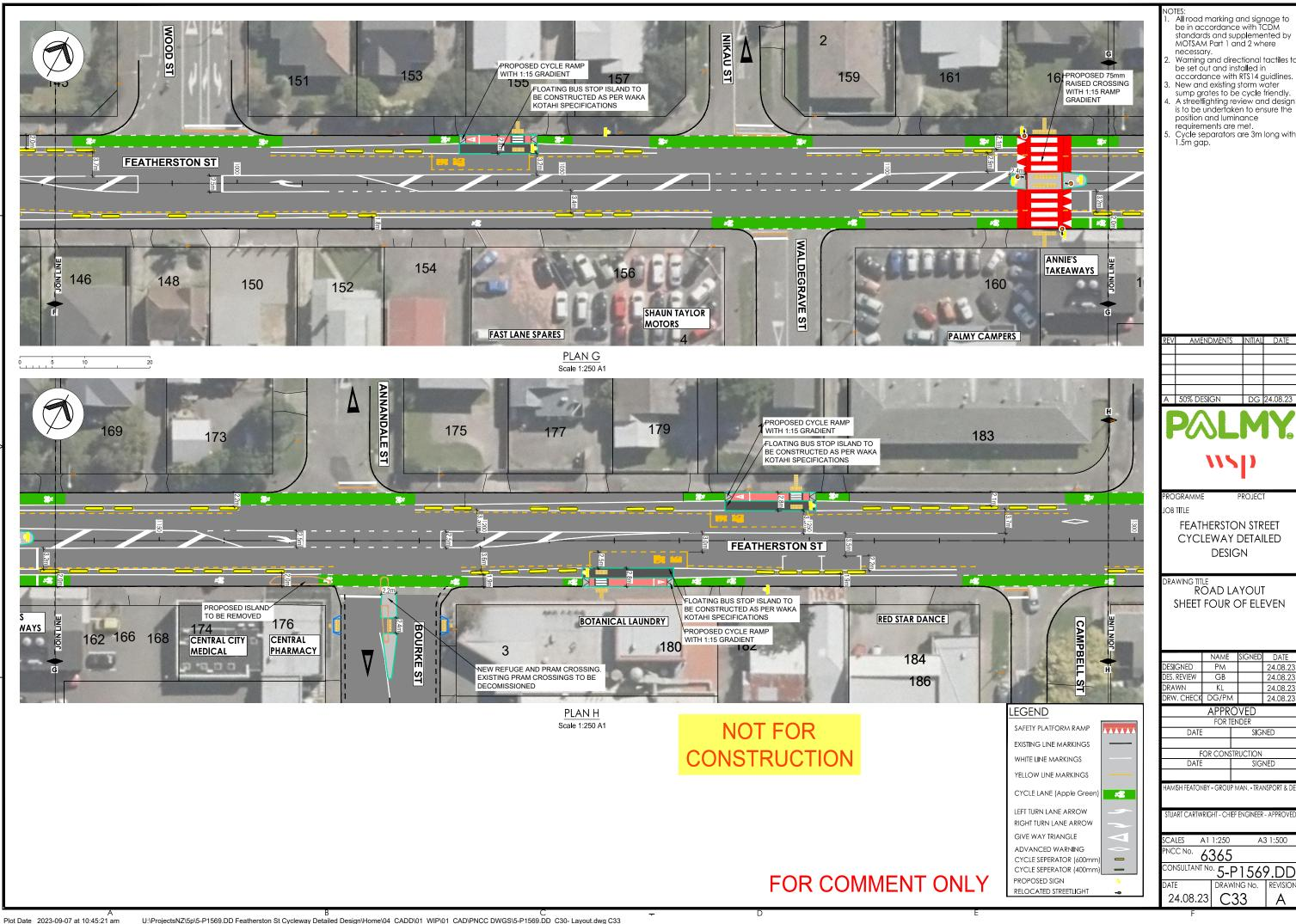
24.08.23 G02

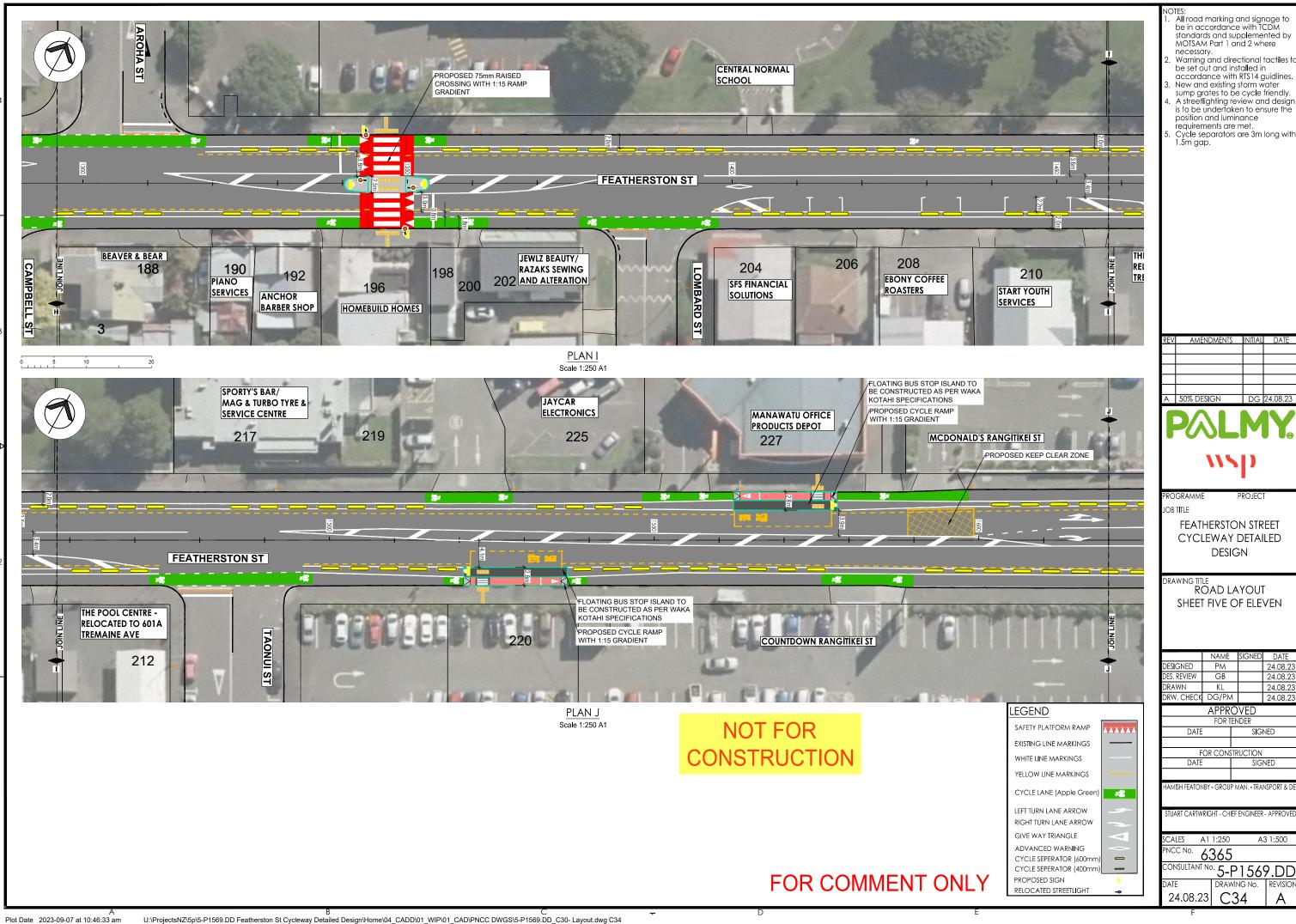
NOT FOR CONSTRUCTION

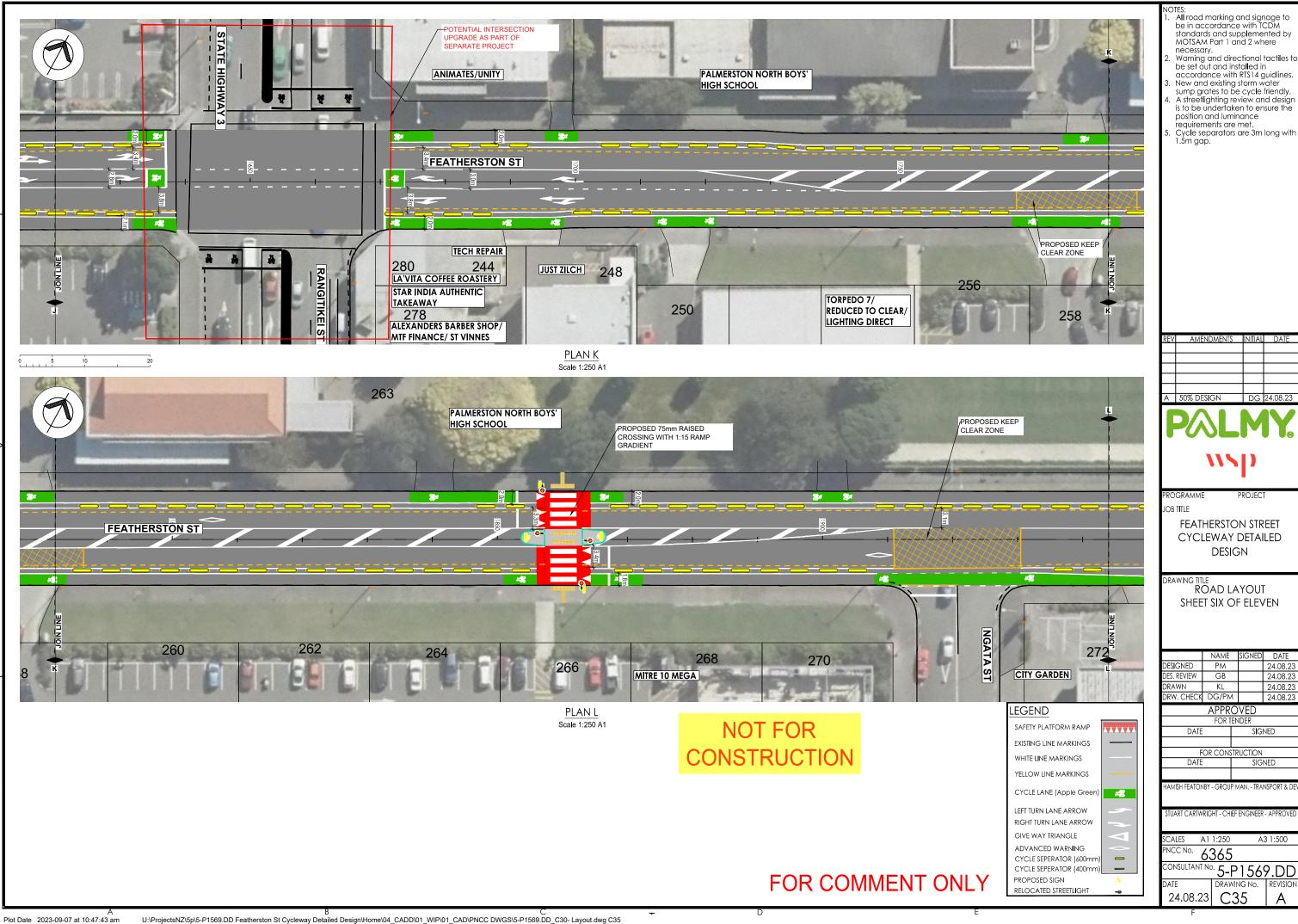


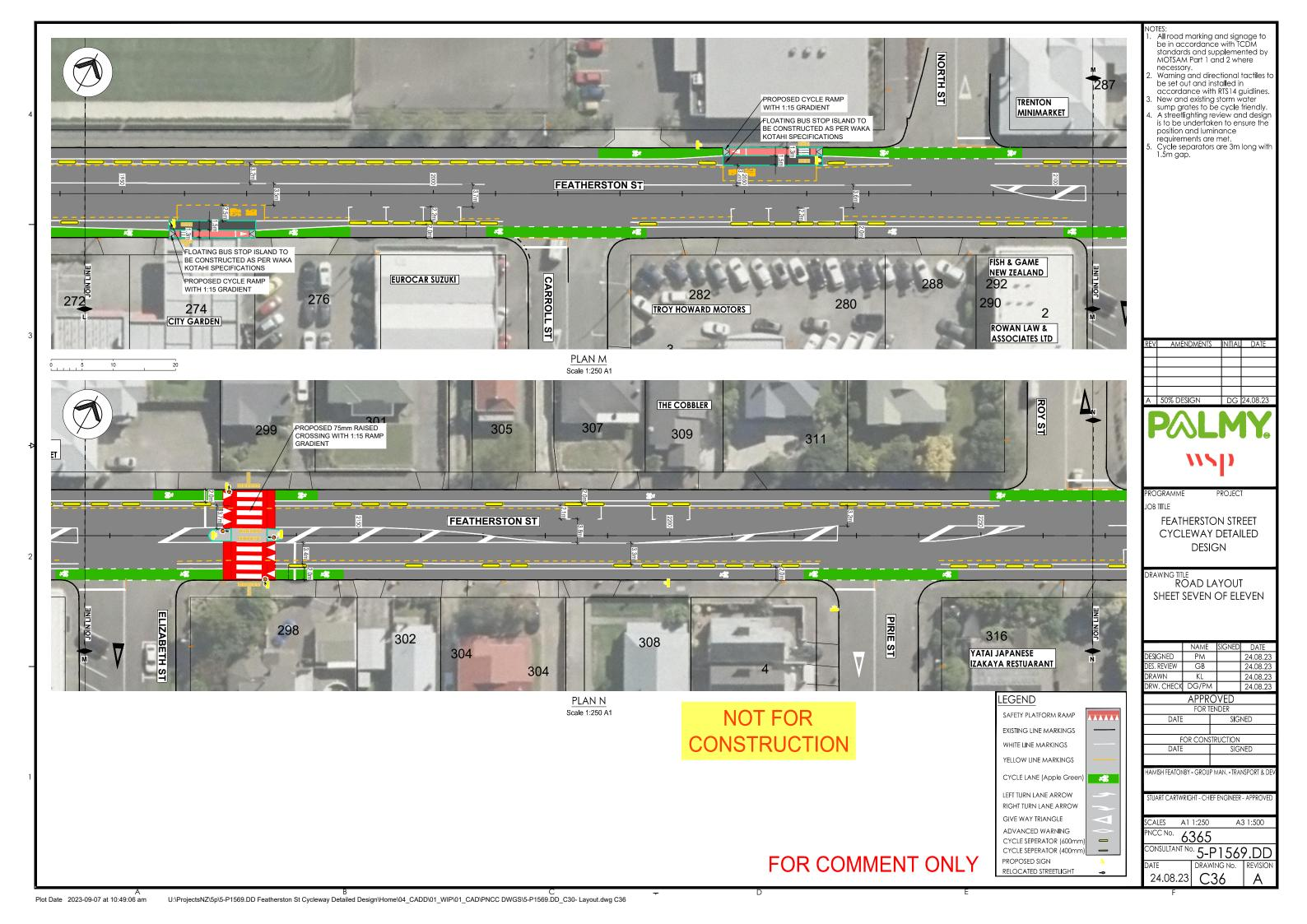


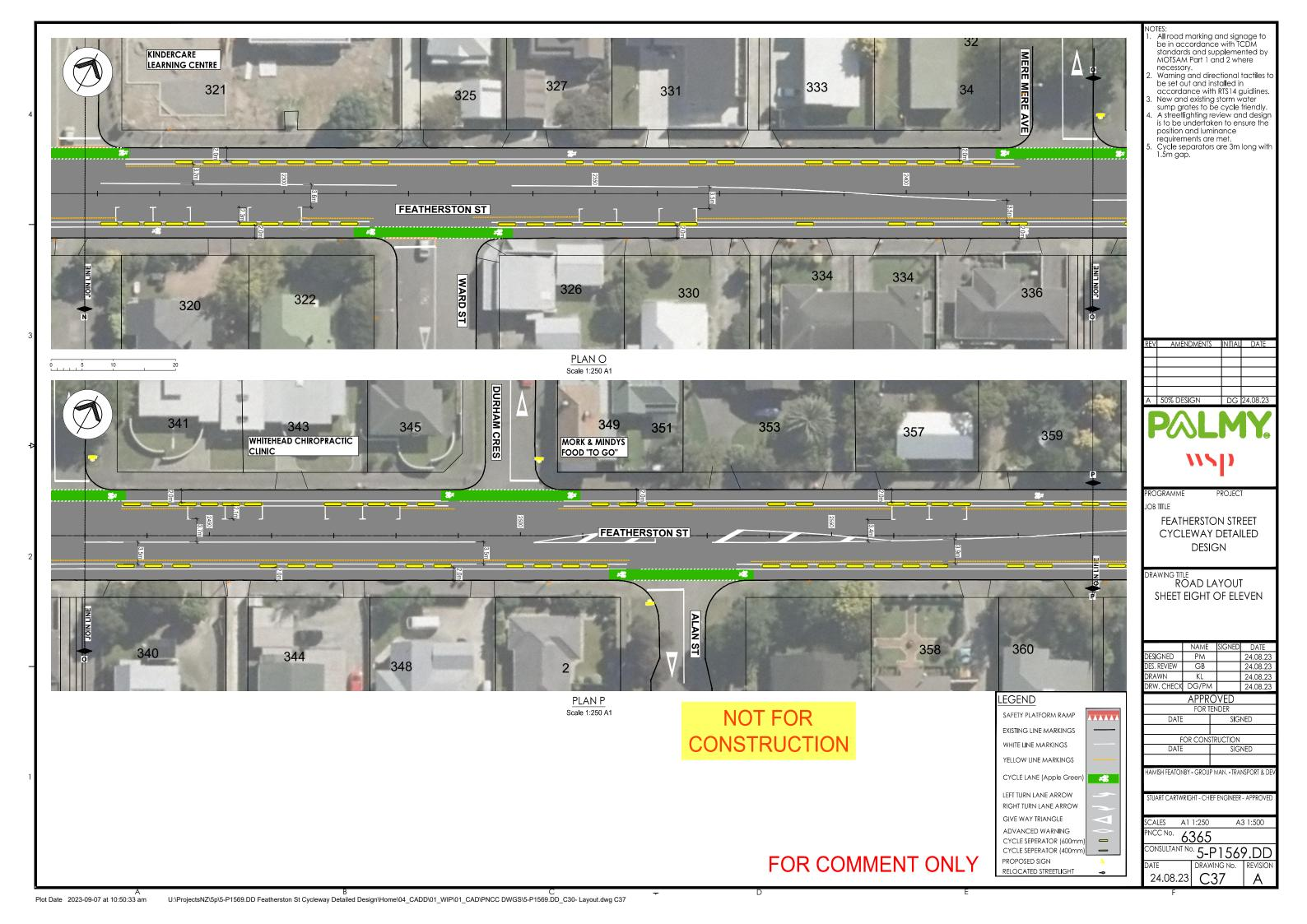


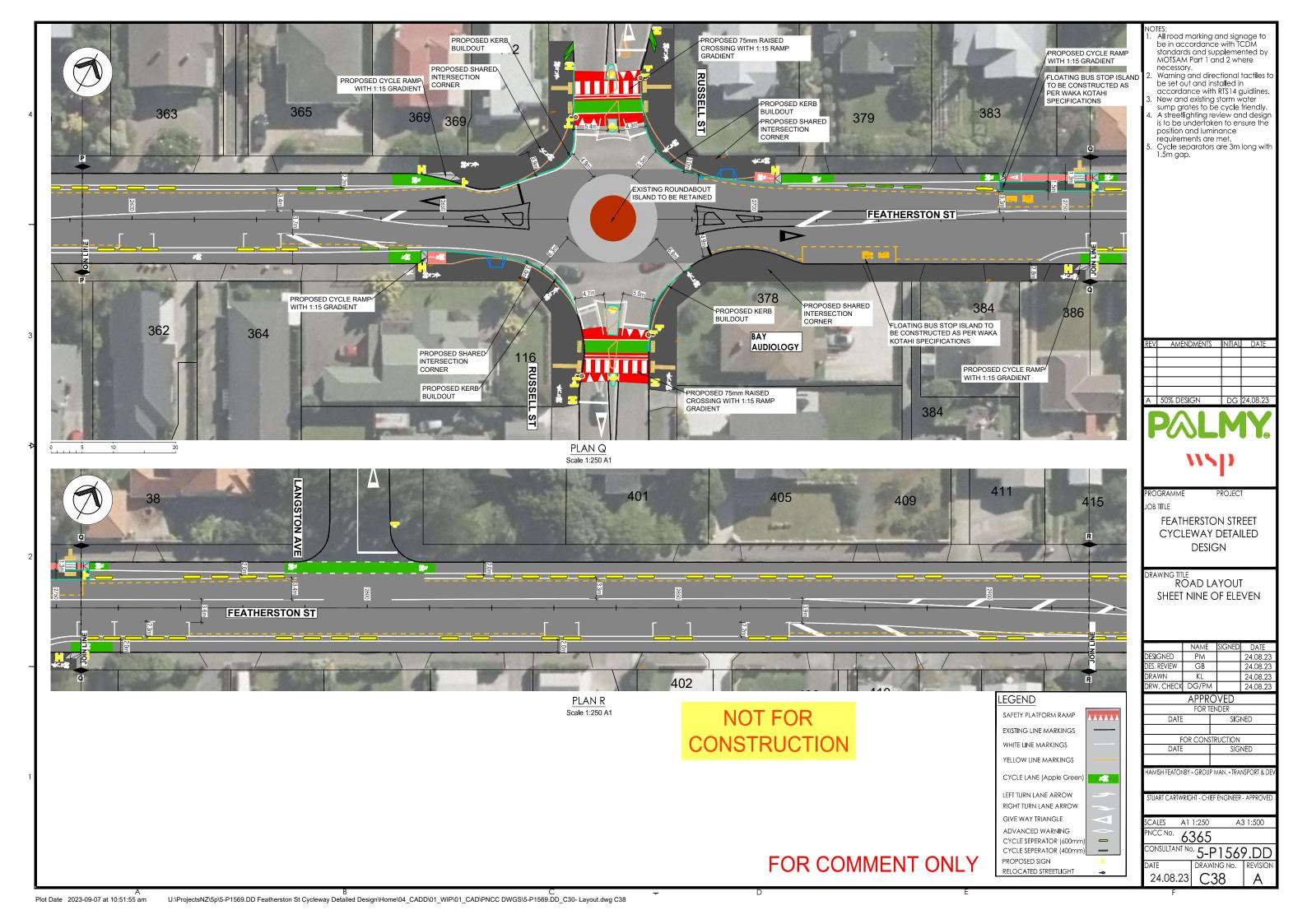


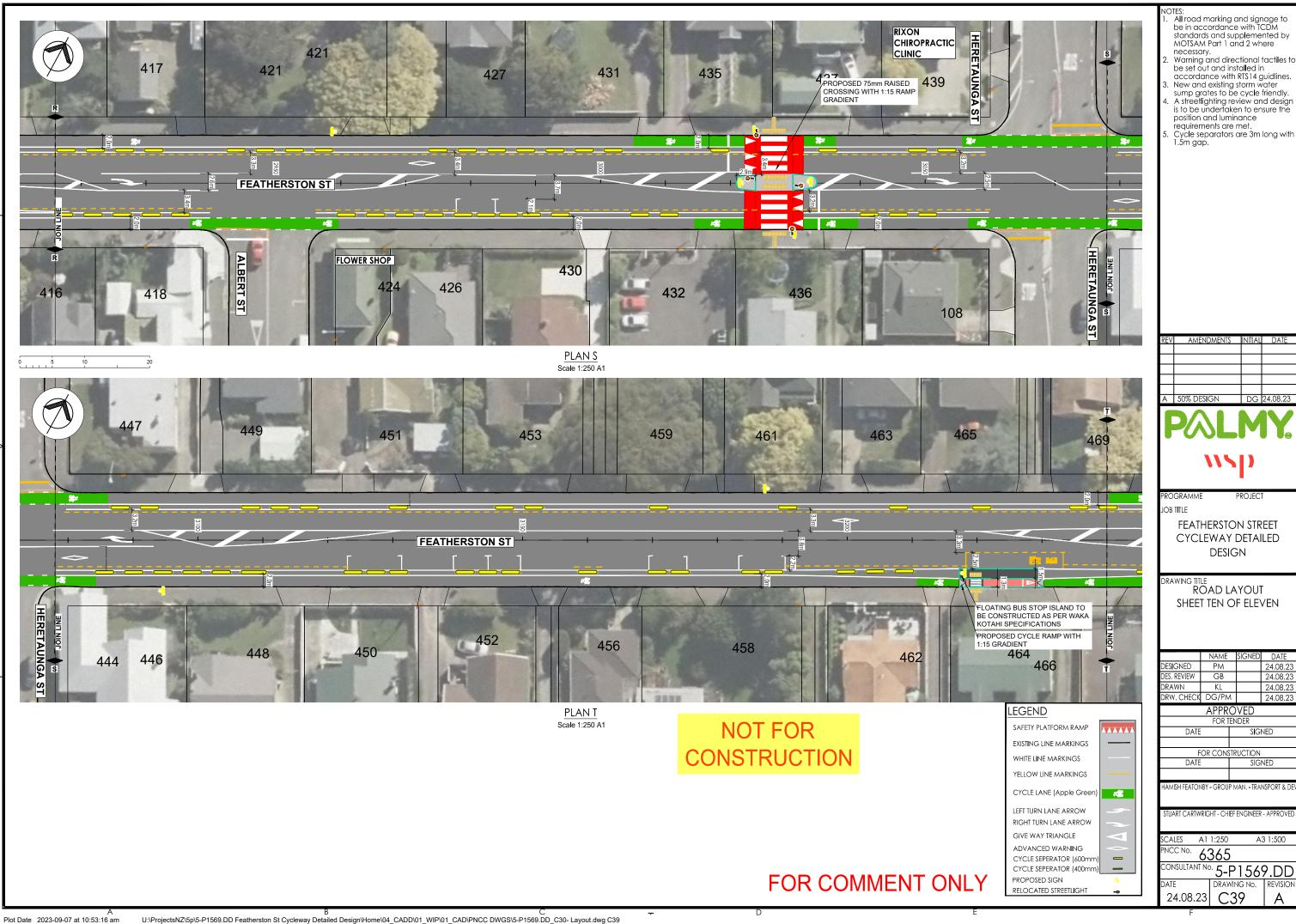


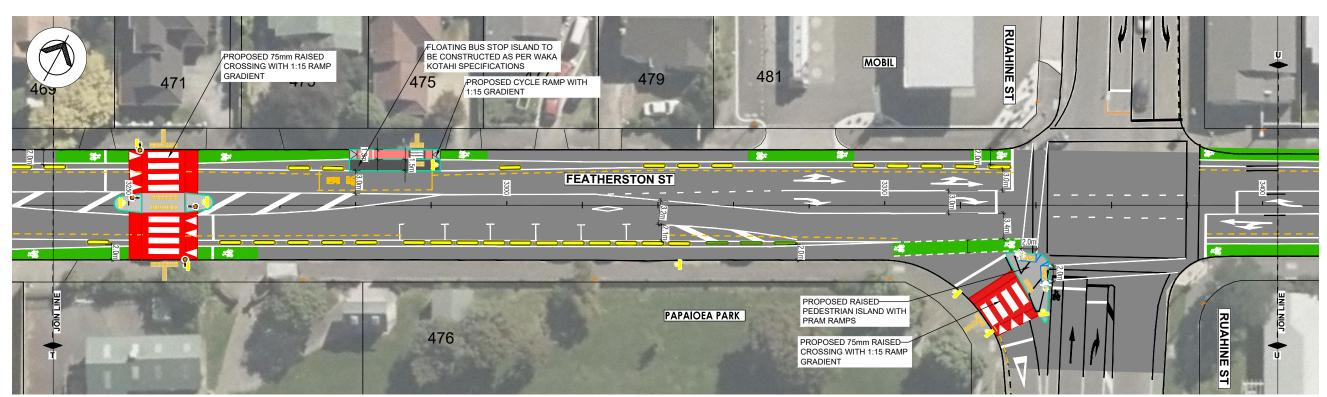












PLAN U Scale 1:250 A1

- OIES:

 All road marking and signage to be in accordance with TCDM standards and supplemented by MOTSAM Part 1 and 2 where

- necessary.

 2. Warning and directional tactiles to be set out and installed in accordance with RT\$14 guidlines.

 3. New and existing storm water sump grates to be cycle friendly.

 4. A streetlighting review and design is to be undertaken to ensure the position and luminance requirements are met.

 5. Cycle separators are 3m long with 1.5m gap.

REV	AMENDMENTS	INITIAL	DATE
Δ	50% DESIGN	DC.	24 08 23



JOB T**I**TLE

FEATHERSTON STREET CYCLEWAY DETAILED DESIGN

DRAWING TITLE ROAD LAYOUT SHEET ELEVEN OF ELEVEN

	NAME	21@MED	DAIE					
DESIGNED	PM		24.08.23					
DES. REVIEW	GB		24.08.23					
DRAWN	KL		24.08.23					
DRW. CHECK	DG/PM		24.08.23					
APPROVED								
FOR TENDER								

APPROVED				
FOR TENDER				
DATE	SIGNED			
FOR CONSTRUCTION				
DATE	SIGNED			

HAMISH FEATONBY - GROUP MAN. - TRANSPORT & DEV

TUART CARTWRIGHT - CHIEF ENGINEER - APPROVE A1 1:250 A3 1:500

NCC No. 6	365	
CONSULTANT NO	·5-P1569	P.DD
ATE	DRAWING No.	REVISION

24.08.23 C40

LEGEND

SAFETY PLATFORM RAMP EXISTING LINE MARKINGS

WHITE LINE MARKINGS YELLOW LINE MARKINGS

CYCLE LANE (Apple Green) LEFT TURN LANE ARROW

RIGHT TURN LANE ARROW GIVE WAY TRIANGLE

ADVANCED WARNING CYCLE SEPERATOR (600mm

PROPOSED SIGN RELOCATED STREETLIGHT

CYCLE SEPERATOR (400mm

NOT FOR CONSTRUCTION

FOR COMMENT ONLY